





Perennial River

NATIONAL ROUTE

MAIN ROAD

SECONDARY ROAD

#### Notes

- Map Scale is 1: 20 000 when printed on A3 Aerial image courtesy of Google Earth Pro 2021

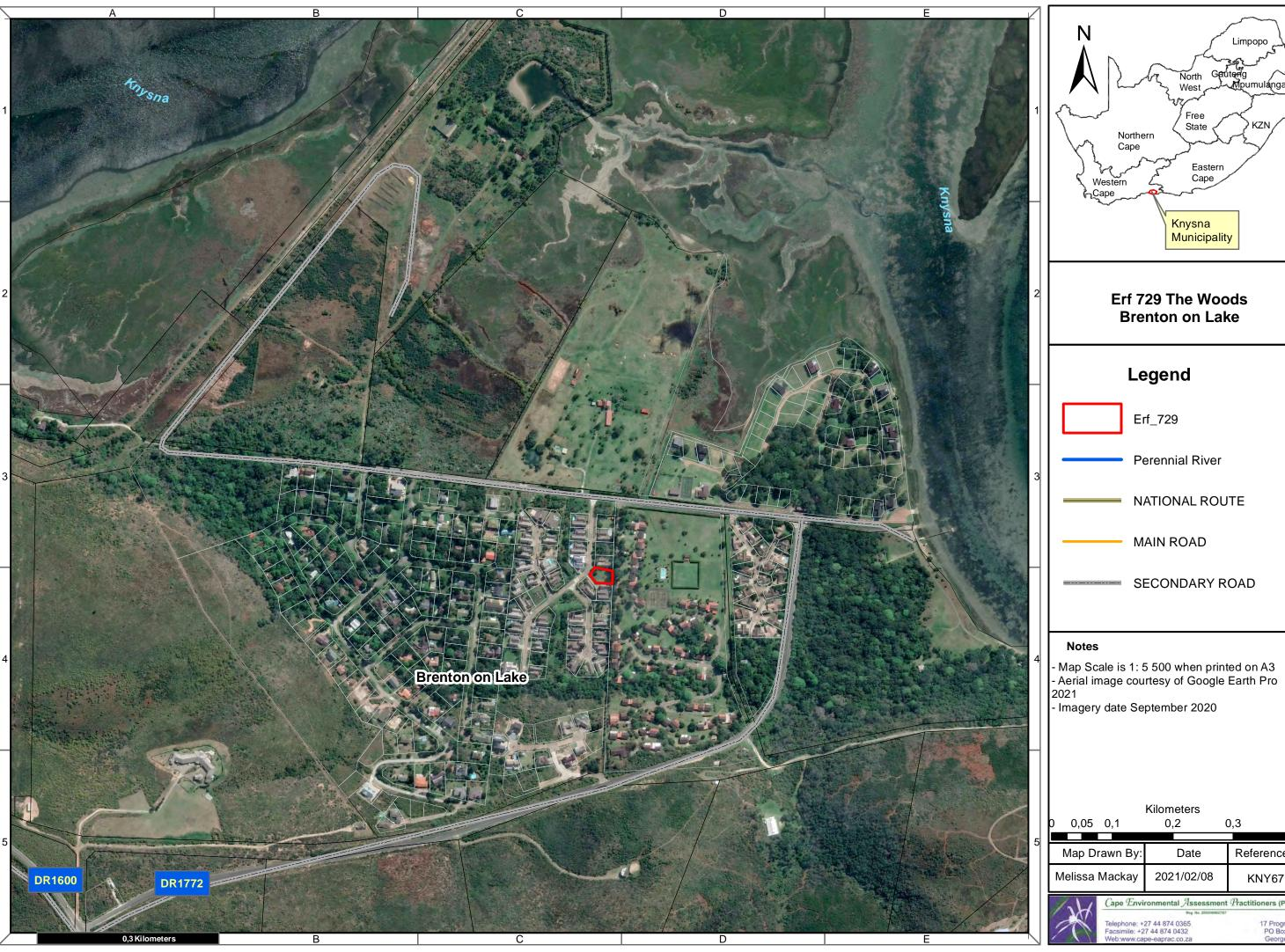
- Imagery date September 2020
   Wind data courtesy of Metar 2017
   Nearest Metar station is George Airport (FAGG) approx. 60kms at 275.31 degrees west

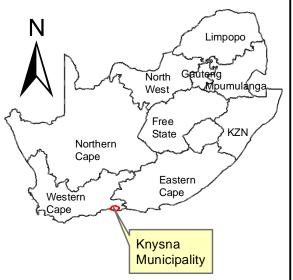
#### Kilometers 0,7

5			
٦	Map Drawn By:	Date	Reference
	Melissa Mackay	2021/02/08	KNY679



1,05





Perennial River

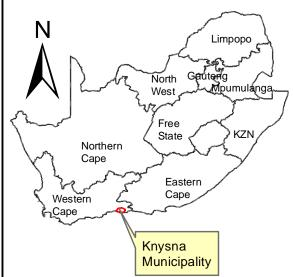
NATIONAL ROUTE

SECONDARY ROAD

	0 0,05	0,1	0,2	0,3	0,4
	Map D	rawn By:	Date	Refere	ence
	Melissa	Mackay	2021/02/08	KNY	<b>⁄67</b> 9







#### Legend

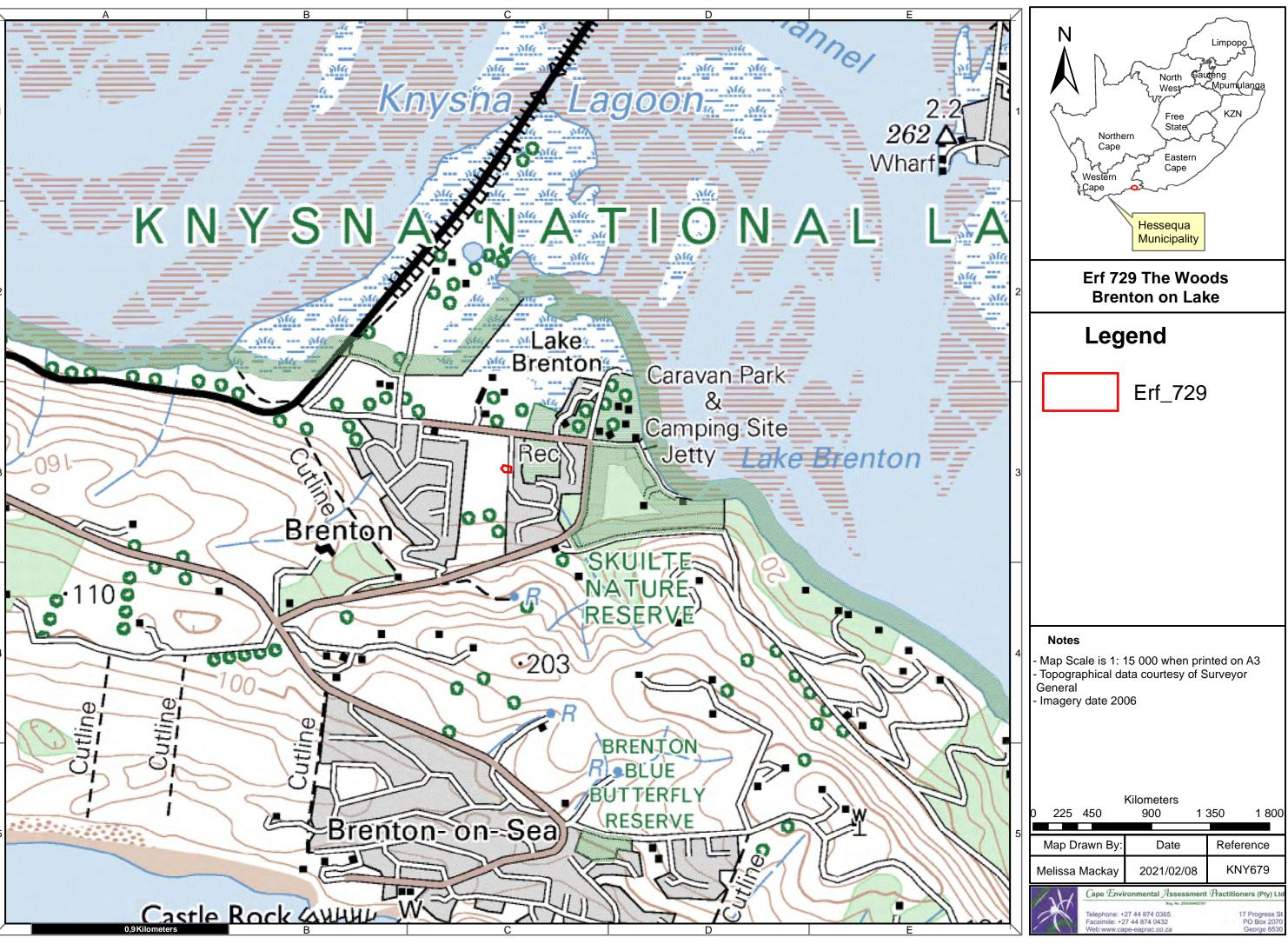
Erf\_729

- Map Scale is 1: 450 when printed on A3 Aerial image courtesy of Google Earth Pro 2021
- Imagery date September 2020

k	Cilometers			
0,0040,008	0,016	0,02	24 0,0	32
Map Drawn Bv:	Date		Reference	

Melissa Mackay 2021/02/08 KNY679







Farm Portions

Erf

SA Protected Areas

Nature Reserve

Protected Environment
SA Conservation Areas

Biosphere Reserve

BSP Protected Areas

Scale: 1:4 514

Date created: February 8, 2021





Legend

Farm Portions

\_\_ Erf

**VEGMAP 2018** 

Estuary

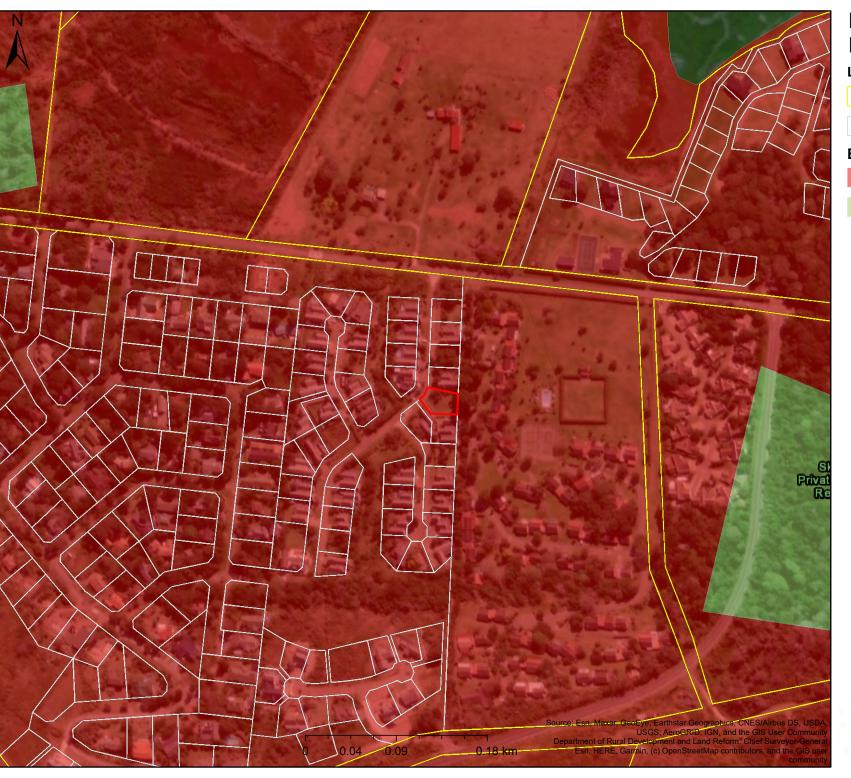
FFd 10 Knysna Sand

**Fynbos** 

Scale: 1:4 514

Date created: February 8, 2021





Legend

Farm Portions

Erf

**Ecosystem Threat Status 2016** 

CR

LT

Scale: 1:4 514

Date created: February 8, 2021





Farm Portions

Erf

Vlok Vegmap

Drain

Fynbos

Forest

Scale: 1:4 514

Date created: February 8, 2021





Legend

Farm Portions

Erf

**BSP ESA: Restore** 

ESA2: Restore from other

land use

**BSP CBA** 

CBA: Terrestrial

CBA: Estuary

**Scale:** 1:4 514

Date created: February 8, 2021





Legend

Farm Portions

Erf

Wetlands (NFEPA)

Estuaries

Wetlands (NWM5)

Estuarine functional zone

Scale: 1:4 514

Date created: February 8, 2021

