



ARISTIDA PV (PTY) LTD

ARISTIDA PV

Transportation Study

Issue Date: 5th August 2022

Revision No: 1 Project No: 17718 Document No: TS_A

Date:	5 th August 2022				
Document Title:	Aristida PV Transportation Study				
Revision Number:	1				
Author:	Merchandt Le Maitre (Pr. Tech Eng.)				
Signature:	Pr. N°: 2018300094	Date: 5 th August 2022			
Reviewed:	Richard Hirst (Pr Tech Eng.)				
Signature:	Pr. N°: 2018300110	Date: 5 th August 2022			
For:	ARISTIDA PV (PTY) LTD				

Confidentiality Statement

© SiVEST SA (Pty) Ltd All rights reserved

Copyright is vested in SiVEST SA (Pty) Ltd in terms of the Copyright Act (Act 98 of 1978). This report is strictly confidential and is to be used exclusively by the recipient.

Under no circumstances should this report, or information contained therein be distributed, reprinted, reproduced or transmitted in any form or by any means, electronic or mechanical, without the written consent of SiVEST SA (Pty) Ltd.

EXECUTIVE SUMMARY

Objective

The Applicant, Aristida PV (Pty) Ltd, proposes the construction of a photovoltaic (PV) solar energy facility, known as the Aristida PV facility, located on a site \pm 7.5 km west of Lichtenburg in the North West Province. The development area is situated within the Ditsobotla Local Municipality within the Ngaka Modiri Molema District Municipality and is accessible via Road P28-4 (R503), located immediately southwest of the development area. The solar PV facility will comprise several arrays of PV panels and associated infrastructure and will have a contracted capacity of up to 120 MW.

The main objective of the 'Transportation Study' is to determine the impact/s of the proposed development on the immediate and greater area concerning transportation. The assessment will comprise a site assessment and include preliminary transportation-related matters arising during the construction phase, through the operation & maintenance phase, up to and including the decommissioning phase of the development. The assessment of these phases will take into account the transportation of normal and abnormal vehicles, which are made up of, among other things; - PV components, construction materials, equipment, construction workers and employees.

The proposed Aristida PV Facility forms part of cluster development with an additional development adjacent to this facility as a separate EIA application: - Themeda PV. Although this report only focuses on the Aristida PV Facility, all two developments are considered for this study as they share common boundaries adjacent to each other.

Key Findings

We don't foresee any major risks concerning the proposed development and therefore include our recommendations in the report to take note of before and during the detailed design and construction stages. It should, however, be noted that several recommendations were highlighted and therefore stated as important.

The development is located in close proximity to an existing road network. Several existing access points are located along Road P28-4 (R503), and to accommodate the adjusted land use, the chosen access position obtains the recommended sight distances of 250 m. Approval and a wayleave application will be required from the North West Department of Public Works & Roads (NWDPWR) before work commences.

The construction phase for this development will typically generate the highest number of additional vehicles. However, it will be temporary, and impacts are considered nominal.

Several mitigation measures are proposed to accommodate the development and reduce the impact on the surrounding road network.

Recommendation

Concerning this report, associated assessment and the findings made within, it is SiVEST's opinion that the Aristida PV and associated grid infrastructure will have a nominal impact on the existing traffic network. The project is therefore deemed acceptable from a transport perspective, provided the recommendations and mitigation measures in this report are implemented. Hence, Environmental Authorisation (EA) should be granted for the EIA application.

DECLARATION BY SPECIALIST

I, MERCHANDT LE MAITRE, declare that -

- I act as the independent specialist in this application;
- I will perform the work relating to the application in an objective manner, even if this results in views and findings that are not favourable to the applicant;
- I declare that there are no circumstances that may compromise my objectivity in performing such work;
- I have expertise in conducting the specialist report relevant to this application, including knowledge of the Act, Regulations and any guidelines that have relevance to the proposed activity;
- I will comply with the Act, Regulations and all other applicable legislation;
- I have no, and will not engage in, conflicting interests in the undertaking of the activity;
- I undertake to disclose to the applicant and the competent authority all material information in my
 possession that reasonably has or may have the potential of influencing any decision to be taken
 with respect to the application by the competent authority; and the objectivity of any report, plan
 or document to be prepared by myself for submission to the competent authority;
- all the particulars furnished by me in this form are true and correct; and
- I realise that a false declaration is an offence in terms of regulation 48 and is punishable in terms of section 24F of the Act.

Signature of Specialist:

Name of Company: SiVEST SA (PTY) Ltd

Date: 5th August 2022

NATIONAL ENVIRONMENTAL MANAGEMENT ACT, 1998 (ACT NO. 107 OF 1998) AND ENVIRONMENTAL IMPACT REGULATIONS, 2014 (AS AMENDED) - REQUIREMENTS FOR SPECIALIST REPORTS (APPENDIX 6)

Regula Append	tion GNR 326 of 4 December 2014, as amended 7 April 2017, lix 6	Section of Report
. ,	specialist report prepared in terms of these Regulations must containdetails of- i. the specialist who prepared the report; and ii. the expertise of that specialist to compile a specialist report including a curriculum vitae;	Refer to Section 4 and Appendix A
b)	a declaration that the specialist is independent in a form as may be specified by the competent authority;	Refer above
c)	an indication of the scope of, and the purpose for which, the report was prepared;	Refer to Section 3
	(cA) an indication of the quality and age of base data used for the specialist report;	Refer to Section 7.2
	(cB) a description of existing impacts on the site, cumulative impacts of the proposed development and levels of acceptable change;	Refer to Section 9 Refer to Section 10
d)	the date and season of the site investigation and the relevance of the season to the outcome of the assessment;	Refer to Section 3
e)	a description of the methodology adopted in preparing the report or carrying out the specialised process inclusive of equipment and modelling used;	Refer to Section 3
f)	details of an assessment of the specifically identified sensitivity of the site related to the proposed activity or activities and its associated structures and infrastructure, inclusive of a site plan identifying site alternatives;	Refer to Section 11
g)	an identification of any areas to be avoided, including buffers;	N/A
h)	a map superimposing the activity including the associated structures and infrastructure on the environmental sensitivities of the site including areas to be avoided, including buffers;	Refer to Figure 10:1
i)	a description of any assumptions made and any uncertainties or gaps in knowledge;	Refer to Section 5
j)	a description of the findings and potential implications of such findings on the impact of the proposed activity, (including identified alternatives on the environment) or activities;	Refer to Section 7 Refer to Section 12
k)	any mitigation measures for inclusion in the EMPr;	Refer to Section 9
I)	any conditions for inclusion in the environmental authorisation;	Refer to Section 9
m)	any monitoring requirements for inclusion in the EMPr or environmental authorisation;	Refer to Section 9
n)	a reasoned opinion- i. (as to) whether the proposed activity, activities or portions thereof should be authorised; (iA) regarding the acceptability of the proposed activity or activities; and	Refer to Section 12
	ii. if the opinion is that the proposed activity, activities or portions thereof should be authorised, any avoidance,	

management and mitigation measures that should be included in the EMPr, and where applicable, the closure plan;	
a description of any consultation process that was undertaken during the course of preparing the specialist report;	N/A
 p) a summary and copies of any comments received during any consultation process and where applicable all responses thereto; and 	N/A
q) any other information requested by the competent authority.	N/A
2) Where a government notice gazetted by the Minister provides for any protocol or minimum information requirement to be applied to a specialist report, the requirements as indicated in such notice will apply.	N/A

ARISTIDA PV (PTY) LTD

ARISTIDA PV FACILITY

TRANSPORTATION STUDY

CONTENTS

1.	INTRO	DUCTION	11
2.	PV FAC	CILITY COMPONENTS	11
	2.1	Solar Farm Components	11
3.	OBJEC	TIVES AND SCOPE OF WORK	12
	3.1	Legal Requirement & Guidelines	12
4.	SPECIA	ALIST CREDENTIALS	13
5.	ASSUN	IPTIONS AND LIMITATIONS	13
6.	PROJE	CT DESCRIPTION	14
	6.1	Locality	14
7.	TRANS	PORTATION	16
	7.1	Existing Road Network	16
	7.2	Existing Traffic Conditions	17
	7.3	Additional Traffic Generation	19
	7.3.1	Construction Phase	19
	7.3.2	Operation & Maintenance Phase (O&M)	22
	7.3.3	Decommissioning Phase	23
	7.4	Aristida PV – External Access & Road Upgrades	23
	7.5	Design Considerations	26
8.	INTERI	NAL LAYOUTS	27
9.	IMPAC	T RATING ASSESSMENT	28
	9.1	Rating System Used to Classify Impacts	29
10.	CUMUI	_ATIVE IMPACT ASSESSMENT	35
11.	COMP	ARATIVE ASSESSMENT OF ALTERNATIVES	36
12.	CONC	USIONS AND IMPACT STATEMENT	36

13.	REFERE	NCES	37
APPEN	IDIX A:	SPECIALIST CURRICULUM VITAE	38
APPEN	IDIX B:	SPECIALIST DECLARATION	39
LIST	OF TA	BLES	
Table 4	:1 Special	ist Credentials & Experience	13
Table 5	:1 Technic	cal Specification for Aristida PV Facility	14
Table 7	:1 Summa	ry of Existing Road Network	16
Table 7	:2 Traffic I	Data / Counts for Road P28-4	17
Table 7	:3 Traffic I	Data / Counts for Road R50506N	18
Table 7	:4 Abnorm	nal Load Dimensions	20
Table 7	:5 Aristida	PV - Proposed Access Positions	23
Table 7	:6 Aristida	PV - Access Road Summary	26
Table 9	:1 Rating	of Impacts Criteria	29
Table 9	:2 Aristida	PV – Impact Rating Table	32
Table 1	0:1 Propo	sed Renewable Energy developments within a 35 km radius	35
LIST	OF FIG	BURES	
Figure	6.1 Aristida	a PV - Regional Context	15
Figure	6.2 Aristida	a PV - Site Locality (Cyan)	15
Figure ¹	7.1 Existin	g Road Network (North West Department of Public Works & Roads – RAMS)	17
Figure ¹	7.2 Abnorr	nal Load on Legal Combination	20
Figure ¹	7.3 Abnorr	nal Load on Long Wheelbase Trailer	20
Figure ¹	7.4 Norma	I & Abnormal Load Transport Routes	22
Figure ¹	7.5 Aristida	a PV - Internal Layouts showing access point	24
Figure ¹	7.6 Existin	g Road P28-4 @ Km 7.15 – East Approaching (Access 1)	24
Figure ¹	7.7 Existin	g Road P28-4 @ Km 7.15 – West Approaching (Access 1)	25
Figure ¹	7.8 Propos	sed Access 1 from Road P28-4 @ Km 7.15	25
Figure ¹	7.10 Typic	al Gautrans Intersection and Farm Access Detail	26
Figure ¹	7.11 Typic	al Provincial Gravel Road Cross Section	27
Figure	8.1 Aristida	a PV - Internal Layouts showing access point	28
Figure	10.1 Propo	osed Renewable Energy Developments within a 35km radius	36

1. INTRODUCTION

SiVEST Civil Engineering Division was appointed by Aristida PV (Pty) Ltd. (hereafter referred to as "Aristida PV") to complete a Transportation Study for the proposed 120 MW Aristida PV Facility and associated grid infrastructure (hereafter referred to as the "proposed facility / facilities") situated \pm 7.5 km west of the town Lichtenburg and is within the Ditsobotla Local Municipality, the greater Ngaka Modiri Molema District Municipality of the North West Province.

The proposed facility and associated grid infrastructure north of Vryburg & Klerksdorp will not be located within Renewable Energy Development Zones (REDZ). However, the development is located between the 'Future Vryburg REDZ' and 'Existing Klerksdorp REDZ'.

The proposed Aristida PV Facility forms part of cluster development with an additional development adjacent to this facility as a separate EIA application: - Themeda PV. Although this report only focuses on the Aristida PV Facility, all two developments are considered for this study as they share common boundaries adjacent to each other.

2. PV FACILITY COMPONENTS

The PV facility will consist of the following:

2.1 Solar Farm Components

The proposed Aristida PV will comprise photovoltaic (PV) panels with a maximum total energy generation capacity of up to 120 MW. The electricity generated by the proposed PV development will be fed into the national grid via a 132 kV overhead power line. In summary, the proposed Aristida PV will include the following components:

- PV panels (number of will be determined in the design phase), connected in series to form a 'string' of panels. Several strings are connected in parallel to form an 'array of modules / panels', each typically between 4 MW and 7 MW, with a maximum export capacity of 120 MW. However, the final number of panels and layout of the PV will depend on the outcome of the Specialist Studies conducted during the EIA process, and detailed design process to be conducted in due course.
- Mounting structures that are either fixed, north-facing at a defined angle or single-axis tracking modules rotating in an east-west direction will be considered. (Will be determined at the design stage)
- Medium voltage electrical transformers (up to 33 kV) adjacent to each inverter station (typical footprint of up to approximately 3 m x 2.5 m) step up the voltage to between 11 kV and 33 kV.
- One (1) new up to 132 kV on-site substation including associated equipment and infrastructure.
- A Battery Energy Storage System (BESS) will be located next to the on-site 33/132 kV substation. The storage capacity and type of technology would be determined later during the development phase but most likely will comprise an array of containers and outdoor cabinets.
- A single inverter station is connected to several 'solar arrays' placed adjacent to the internal road.
- The inverter station will be connected to the proposed substation via medium voltage (up to 33 kV) cables. Cables will be buried underground along access roads wherever technically feasible.
- An overhead line servitude of up to 36 m wide for the the 132 kV line (to be located within a 100 m wide assessment corridor).
- Internal roads up to approximately 8 m wide will provide access to each PV panel and inverter station. Existing site roads will be used wherever possible, although new site roads will be constructed where necessary.

Aristida PV (PTY) LTD

SIVEST Civil Engineering Division

- One (1) construction laydown area of up to approximately ±3.0 ha. It should be noted that no construction camps will be required to house workers overnight as all workers will be accommodated in the nearby town.
- Operation and Maintenance (O&M) buildings, including offices, a guard house, operational control
 centre, O&M area / warehouse / workshop, canteen, visitor centre, and ablution facilities to be
 located on the site identified as Auxiliary Buildings. This site area is approximately ±1.0 ha.
- A new ±2.0 m high perimeter fence around the site perimeter will be erected.
- Water will be sourced from existing boreholes within the application site or trucked in should the boreholes within the application site be limited.

3. OBJECTIVES AND SCOPE OF WORK

The main objective of the 'Transportation Study' is to determine the impact/s of the proposed development on the immediate and greater area concerning transportation. The assessment will comprise a site assessment and include preliminary transportation-related matters arising during the construction phase, through the operation & maintenance phase, up to and including the decommissioning phase of the development. The assessment of these phases will take into account the transportation of normal and abnormal vehicles, which are made up of, among other things; - PV components, construction materials, equipment, construction workers and employees.

The scope of work consists of the following:

- a) A site investigation (completed on the 30th March 2022).
- b) Consultations with the relevant authorities and / or stakeholders include collecting traffic data and information.
- c) Desktop analysis of traffic data and information from the various authorities and / or stakeholders. The analysis includes the evaluation of the road network's capacity (if required).
- d) Evaluate the impact of the proposed development on the existing road network / traffic volumes and populate a suitable 'Impact Rating System'.
- e) Determine specific traffic needs during the different phases of implementation.
- f) Conclude & propose possible mitigation measures.
- g) Identify the position and suitability of the preferred access road alternatives.
- h) Confirm the required clearances for the necessary equipment to be transported from the point of delivery to the various sites.
- i) Confirm freight and transport requirements during construction, operation and maintenance period.
- j) Propose origins and destinations of equipment.
- k) Determine Abnormal load requirements (if any).
- Seasonal impacts do not affect the assessment.

3.1 Legal Requirement & Guidelines

Key legal requirements and guidelines for the proposed facilities are as follows:

 Government Notice 509 (GN509), as published in Government Gazette 40229 of 2016 and refers to the National Water Act, 1998 (Act No. 36 of 1998)

Aristida PV (PTY) LTD

SIVEST Civil Engineering Division

- National Environmental Management Act, 1998 (Act No 107 of 1998) (NEMA)
- National Water Act, 1998 (Act No 36 of 1998) (NWA)
- Road Safety Act (Act No 93 of 1996)
- National Road Traffic Regulations, 2000

4. SPECIALIST CREDENTIALS

Merchandt Le Maitre from SiVEST Consulting Engineers compiled this Transportation Study. He has a B Tech (Baccalaureus Technologiae) in Civil Engineering with over 17 years of experience, with 12 years in renewable energy. His extensive experience in the different facets of Civil Engineering means he can advise clients in the renewable energy sector in; geotechnical engineering, topographical studies, stormwater management, water demand, transportation studies, access / layout designs and glint & glare assessments. A full Curriculum Vitae is included in 'Appendix A.'

Table 4:1 Specialist Credentials & Experience

Company	SiVEST (Pty) Ltd						
Contact Details	merchandtm@sivest.co.za						
Qualifications	B Tech (Baccalaureus Technologiae) in Civil Engineering						
Professional	Pr. Tech Eng – Engineering Council of South Africa						
Registrations &	MSAICE – Member of South African Institute of Civil Engineers						
Memberships	SAWEA – South African Wind Energy Association						
	Tooverberg WEF						
	Umsobomvu PV						
	Droogfontein 3 PV						
	Mierdam PV						
Expertise to carry	Dwarsrug PV						
out the	Platsjambok West PV						
Transportation	Platsjambok East PV						
Study	Loeriesfontein 3 PV						
	Koeris BESS						
	Koup 1 & 2 WEF						
	Beaufort West WEF						
	Lephalale Solar Project						

5. ASSUMPTIONS AND LIMITATIONS

The following assumptions and limitations are to be noted:

- The analysis is based on the information provided at the time by Aristida and its representatives.
- Digital Terrain Model: 25m DEM from NGI (2014) & 2m DEM from GeoSmart (2016:2626AA)
- Technical Specifications for the Facility:

Table 5:1 Technical Specification for Aristida PV Facility

Tachnical Component	Dimensions
Technical Component	
PV Tracking System	Fixed axis tracking has been used for these
	simulations as it has the most significant
	impact on the surrounding road network
Height of PV Panels	≤ 5.5 m
Area of PV Array	± 251 ha
Number of Panels and Inverters	To be determined at the detailed design
	phase
Area of Inverter / Transformer stations /	The inverter / transformer stations will be
substations /	located within the area of the PV array, while
	the main HV transformers will be located
	within the substation complex
BESS	Up to 4 ha
Voltage of Substation Complex	11 kV / 132 kV – 33 Kv / 132 kV
Area of Substation Complex	≤ 3 ha
Height of Substation Complex	≤ 25 m
The area occupied by laydown areas	Temporary Laydown Area: ± 5 ha (per
(Permanent and Construction)	facility)
	Permanent Laydown Area: Less than ± 1 ha
	will remain in place for operations (per facility)
The area occupied by Buildings	≤ 1 ha for a site office and O&M buildings
, , ,	ŭ .
Length of Access Road	≤ 3 km
Width of Access Road	Up to 8 m
Length of Internal Roads	≤ 25 km
Width of Internal Roads	Up to 8 m
Construction Period	± 12 months

- Traffic Station Data / Counts and trip generation calculations are for one direction only and do not include return trips unless indicated.
- This assessment is limited to the impact of the development traffic on the network, not on the wider impacts known as background traffic. Such impacts can only be addressed in a detailed Traffic Impact Study, which considers actual traffic counts undertaken during peak periods.
- The information provided in this report is an informed estimate. However, construction-related traffic may vary and be different from the information provided during construction phases because of supplier delivery schedule changes.
- Some of the figures provided are indicative as many of the components are still at the design stage and will only be confirmed closer to the construction time.

6. PROJECT DESCRIPTION

6.1 Locality

Aristida PV facility and associated infrastructure are located \pm 7.5 km west of Lichtenburg in the North West Province. The facility is adjacent to regional road P28-4 (R503) between Lichtenburg and Bakerville (Refer to **Figure 6:2**) in the Ditsobotla Local Municipality and greater Ngaka Modiri Molema District Municipality as indicated in **Figure 6:1**.

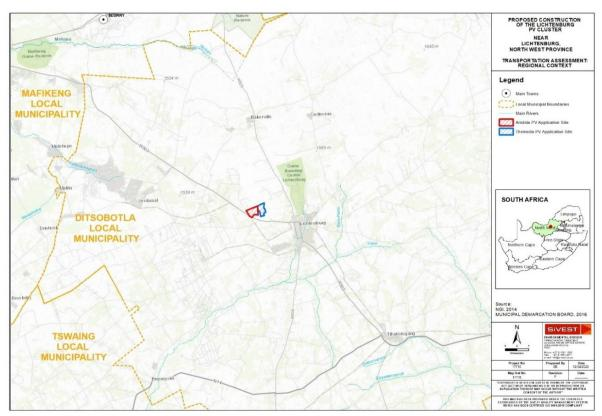


Figure 6.1 Aristida PV - Regional Context

The PV facility will be located on the following properties (Refer to Figure 6:2):

Portion 7 of the Farm Elandsfontein 34

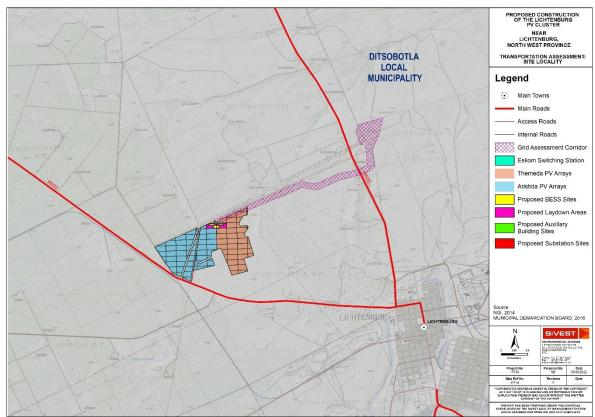


Figure 6.2 Aristida PV - Site Locality (Cyan)

7. TRANSPORTATION

Portion 7 of the Farm Elandsfontein 34 obtains access from Road R503; the Aristida PV development does not have direct access from the surrounding road network; however, the development is near national and provincial roads where access can be obtained.

Regional road P28-4 (R503) is located to the south of the development and is currently being managed by the North West Department of Public Works & Roads (NWDPWR). The intention is to register a new Right of Way (ROW) servitude over the Aristida PV development with the landowner to provide access between the development and Road P28-4 where direct access can be obtained. The intention is to apply for a new farm access and complete minor upgrades to accommodate the intended vehicles from the adjusted land use.

The site, respective access points and internal layouts will be discussed in more detail in the sections below.

7.1 Existing Road Network

The existing road network surrounding the proposed development is well established and provides a high degree of mobility and access. The mobility roads join the major centres and towns with each other, while access roads provide access roads to serve smaller nodes and individual properties.

The existing road networks in the North West Province are predominantly mobility roads; in most cases, the arterials and collector roads are surfaced. The surfaced roads are generally in a fair condition with many of the roads requiring remedial action in the short and medium term.

Roads impacting this development have been indicated in **Figure 7:1** and summarised in **Table 7.1** below.

Table 7:1 Summary of Existing Road Network

abio III cammary of Externity from the first terms of the first terms						
Route	Surface	RCAM Class	Section	Jurisdiction		
R50505 (R505)	Asphalt	R3	R3 Lichtenburg – Ottoshoop S.			
DR2435	Gravel	R5	R50505	NWDPWR		
DR2095	Gravel	R4	Bakerville	NWDPWR		
DR2379	Gravel	R4	Klipkuil	NWDPWR		
P28/4 (R503)	Asphalt	R2	Lichtenburg - Mahikeng	NWDPWR		

^{*} NWDPWR - North West Department Public Work & Roads



Figure 7.1 Existing Road Network (North West Department of Public Works & Roads – RAMS)

7.2 Existing Traffic Conditions

Existing traffic data for Road P28-4 and Road R50505 were obtained from the NWDPWR and SANRAL.

Table 7:2 Traffic Data / Counts for Road P28-4

Route	Site ID	Distance (Km)	Location	Traffic Stream (TS) to			Light Vehicles	Heavy Vehicles (ADTT)	Total Vehicles (ADT)	Highe (Time o	st Vol of Day)
		(*)		TS1	TS2			(vehicles	per day)	TS1	TS2
P28/4 (01)	P0010	Km 0-6	Lichtenburg	Lichtenburg	Mahikeng	2	7100*	1853*	8953*	N	/A
P28/4 (02)	P0020	Km 2-6	Lichtenburg	Lichtenburg	Mahikeng	2	5202	664	5866	N	/A
P28/4 (04)	P0040	Km 2-6	Lichtenburg	Lichtenburg	Mahikeng	2	7496*	525*	8514*	N	/A
P28/4 (06)	P0060	Km 2-6	Lichtenburg	Lichtenburg	Mahikeng	2	4046	457	4503	N	/A

^{*}Information from the NWDPWR incorrect

All four (4) sections of Road P28-4 above are located between Lichtenburg and Mahikeng, with minor intersecting roads joining the road between each section. The minor roads joining Road P28-4 do not add the traffic volume to explain the inconsistent data in the table above.

Table 7:3 Traffic Data / Counts for Road R50506N

	Light Vehicles	Heavy Vehicles	Total Vehicles	Directional Split (North : South)
R50506N				
Km 4.36				
Station No: Temporary				
Date: 2018/10/30 – 2018/11/09				
Morning 7:00-8:00	186	27	213	46.5 : 53.5
Afternoon 16:00-17:00	181	32	213	55.2 : 44.8
Average Annual Daily Trips	1983	298	2281	49.5 : 50.5
	Station Co	ount Chart		
250 200 150 100		-Day Hourly Flow -Dir2 Heav		
0 Mo Tu	We	Th Fr	Sa	Su

Although hourly recorded traffic data was not available from the NWDPWR, the data received from SANRAL in **Table 7:3** could be used as an indication of the peak periods, as both roads are mobility roads between major centres or towns. Therefore, the peak periods for Road P28-4 are assumed to be in the morning (AM) and afternoon (PM). Furthermore, the figures and tables above indicate the roads are below ±2500 vph (vehicles per hour) for a typical two-lane two-way road.

Revision No. 1

7.3 Additional Traffic Generation

The construction phase typically generates the highest number of trips for the proposed facility. Construction will typically involve access roads, foundations, frames, PV panels, electrical cables / transformers / switch gears / substations / BESS installations and the delivery of these materials / equipment / abnormal loads on the public road network.

It is assumed that no staff or labour will reside on the construction site, other than security, and therefore all will reside in the town Lichtenburg or nearby towns.

7.3.1 Construction Phase

Calculations and our experience from previous PV developments confirm the construction phase will generate the greatest additional traffic to the surrounding road network. The impact will be on the surrounding road network, increasing dust generation, noise and road maintenance.

The civil construction period for PV developments typically takes place between months 2-8 on a development of this size. This development of \pm 251 ha PV panels will generate a total of \pm 38 additional vehicle trips per day for this period on the surrounding road network. Of these vehicle trips, \pm 23 vehicle trips will occur at the peak of the construction phase transporting staff and labour. Typically, these trips will be in the morning between 6:00 – 7:00 and the afternoons between 17:00 – 18:00. These trips will coincide before the 'morning' and after the 'afternoon' peak periods.

The remaining \pm 15 vehicle trips will mostly occur during the 'weekday midday' period to deliver construction material. Of these \pm 15 vehicle trips, less than one will be abnormal loads (discussed further in **Section 7.3.1.1**). Assuming a 9 hr workday, the \pm 15 vehicles during the 'weekday midday' period will equate to \pm 2 vehicle trips / hour.

In terms of *TMH16 - South African Traffic Impact and Site Traffic Assessment Manual*, this development generates less than 50 peak hour trips, and hence a 'Traffic Impact Assessment' will not be required. The resultant impact of this development on the surrounding road network during the construction period is therefore seen as minimal.

The specific traffic needs for this phase of the development.

- Reduction in vehicle speed
- Reduction in dust generation
- Adequate law enforcement
- o Appropriate, timely and high-quality maintenance of roads
- o Implementation of pedestrian safety initiatives
- o Regular maintenance of farm fences and access cattle grids
- Continuous engagement with the North West Department of Public Works & Roads (NWDPWR).

7.3.1.1 Abnormal Loads

Abnormal loads are described as loads that, for all practical purposes, cannot be transported on a vehicle or vehicle without exceeding the limitations described in the 'National Road Traffic Regulations (2000)'.

These vehicles exceed the limitations as a result of one of the following.

- Dimension Abnormality
 - Length

Aristida PV (PTY) LTD

SIVEST Civil Engineering Division

- o Width
- Height
- Overhangs
- Load Projections
- o Wheelbase

Mass Abnormality

The transportation of abnormal loads from their origin to the proposed facility has been assumed to be primarily from Gauteng and the Port of Durban. Therefore, for this assessment, it has been assumed all equipment such as electrical transformers, switch gear etc. and site establishment equipment in the form of construction equipment and offices from Gauteng and BESS from the Port of Durban.

Examples of the office transportation methods (**Figure 7:2**) and construction equipment (**Figure 7:3**) are included below.

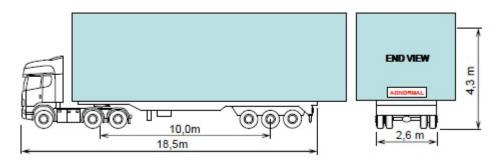


Figure 7.2 Abnormal Load on Legal Combination

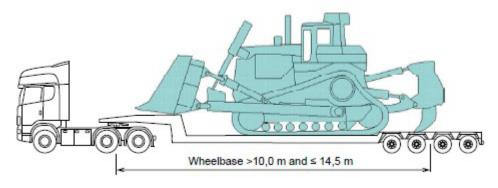


Figure 7.3 Abnormal Load on Long Wheelbase Trailer

The geometric clearance requirements associated with transporting these abnormal loads are shown in **Table 7:4** below. However, we note that the figures above and the table below are indicative as many of the components are still at the design stage and will only be confirmed closer to the construction time.

Table 7:4 Abnormal Load Dimensions

Abnormal Load Dimensions				
Transported Load	Typical Dimensions			
Transported Load	Length (m)	Width (m)	Height (m)	
Transformers & Switch Gear	27	4.5	4.5	

Aristida PV (PTY) LTD

SIVEST Civil Engineering Division

Aristida PV - Transportation Study

Abnormal Load Dimensions			
Construction Equipment	13	4.0	4.5

^{*} Please note the values above are estimates based on data currently available

Before any Abnormal Load conveying equipment to the facility, approval must be obtained in the form of a permit from the Department of Transport (DoT). The permit application will be completed by specialists in the transportation of Abnormal loads and will conform to 'The Road Traffic Act, 1996 (Act No 93 of 1996)'. The application includes route clearances from Telkom and Eskom, after which the application is submitted to DoT. They, in turn, consult with the SANRAL and each Local Municipality and Provincial Authority travelling through before issuing a permit.

7.3.1.2 Permitting for Abnormal Loads - General Rules

The limits recommended in TRH 11 - Guidelines for Granting of Exemption Permits for the Conveyance of Abnormal Loads and for other Events on Public Roads are intended to serve as a guide to the Permit Issuing Authorities. It must be noted that each Administration has the right to refuse a permit application or to modify the conditions under which a permit is granted. It is understood that:

- A permit is issued at the sole discretion of the Issuing Authority. The permit may be refused because of the condition of the road, the culverts and bridges, the nature of other traffic on the road, and abnormally heavy traffic during specific periods or for any other reason.
- o A permit can be withdrawn if the vehicle is found unsuitable to be operated upon inspection.
- During specific periods, such as school holidays or long weekends, an embargo may be placed on the issuing of permits. Embargo lists are compiled annually and are obtainable from the Issuing Authorities.

7.3.1.3 Proposed Normal & Abnormal Load Routes

The transportation of Normal & Abnormal goods has been indicated in **Figure 7:4** below and will be primarily from Gauteng and the Port of Durban.

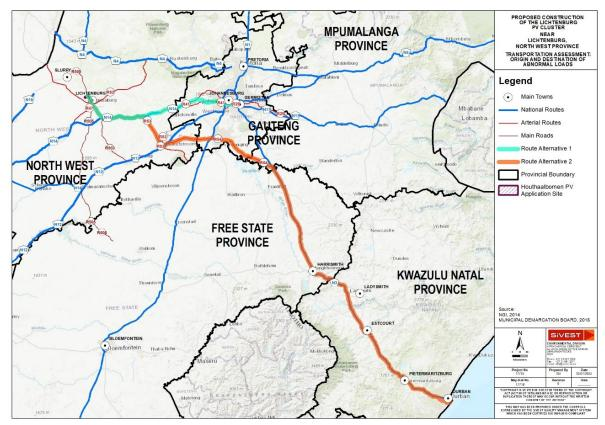


Figure 7.4 Normal & Abnormal Load Transport Routes

We recommend that a more comprehensive route analysis be completed before construction to better understand the works required and the potential risks.

7.3.2 Operation & Maintenance Phase (O&M)

The Aristida PV has been designed with a 20-25 year lifespan and could be increased if financially viable. The O&M during the 20-25 year period will typically be in the form of a small general maintenance team during the O&M period. Any maintenance required, including a new transformer or switch gear, will be classified as an abnormal load, and the traffic generated by this will be negligible in the greater scheme of the development. The most significant contributor of traffic in this phase will therefore only comprise employees commuting to and from the site.

We assume a maximum number of \pm 50 employees will be employed during the project's 20-25 year life span. Therefore, the assumption is that the employees will commute together; hence, a total of \pm 20 additional trips will be added to the existing road network during the morning and afternoon. In addition to the staff, commuting will be the collection of waste and sanitation. These are assumed to generate an additional \pm 2 vehicles / week onto the existing road network; therefore, the sum of this phase will have a low to negligible impact.

The specific traffic needs for this phase of the development.

- Reduction in vehicle speed.
- Reduction in dust generated.
- Adequate law enforcement.
- o Appropriate, timely and high-quality maintenance of gravel roads.
- o Implementation of pedestrian safety initiatives.

- o Regular maintenance of farm fences and access cattle grids; and
- Continuous engagement with the North West Department of Public Works & Roads (NWDPWR).

7.3.3 Decommissioning Phase

Decommissioning of the Aristida PV will generate considerably fewer trips than the construction phase. It is estimated that the decommissioning phase will generate an additional \pm 10 vehicles / day over a period of 12 – 14 months. The material removed will be transported back to Gauteng for recycling. The impact of this phase will therefore be low.

The specific traffic needs for this phase of the development.

- Reduction in vehicle speed.
- Reduction in dust generated.
- o Adequate law enforcement.
- o Appropriate, timely and high-quality maintenance of gravel roads;
- Implementation of pedestrian safety initiatives.
- o Regular maintenance of farm fences and access cattle grids; and
- Continuous engagement with the North West Department of Public Works & Roads (NWDPWR).

7.4 Aristida PV – External Access & Road Upgrades

The Aristida PV facility will be located on Portion 7 of the Farm Elandsfontein 34, with one (1) possible access point emanating from Road P28-4 (R503. Access 1 as indicated in **Figure 7:5** and **Table 7:5** below.

The access point for the proposed development are:

Table 7:5 Aristida PV - Proposed Access Positions

Access No.	Road No.	Position	Access Status	Loca	ation
Access 1	P28-4	Km 7.15	New Gravel	26°08'01.39" S	26°04'45.00" E

This new road is ±3.0 km long and obtains access from Road P28-4 (R503). The route continues north within the Aristida PV development, not following any cadastral boundaries towards the northern farm boundary, where the road turns in an easterly direction towards the site access, O&M buildings, laydown areas, BESS and substation.

The regional road P28-4 (R503) is maintained under the auspices of NWDPWR and is classified as a Class R2 in terms of the RCAM Classification – Major Arterial Road with an average road reserve width of 36 m and a road surface of 6.0 m wide and a 2 m wide surfaced shoulder on both sides. The road has a design speed of 80 km/h.

The proposed access points are located along Road P28-4, which is indicated in the images below. The minimum required sight distance applicable to a road at 80 km/h is 250 m. Hence, the current sight distance of >350 m west and >350 m east approaching is achieved at the proposed access location. and therefore the proposed access point is acceptable.

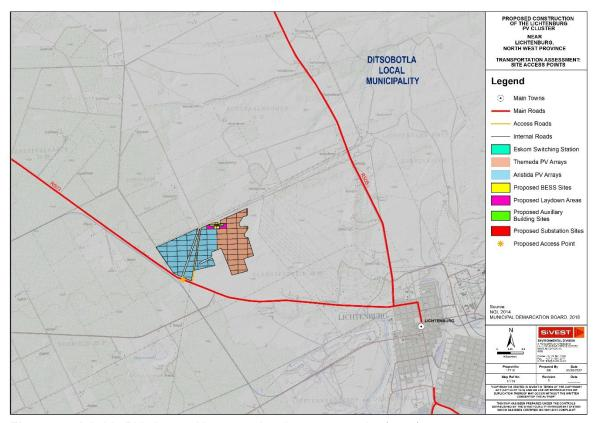


Figure 7.5 Aristida PV - Internal Layouts showing access point (cyan)



Figure 7.6 Existing Road P28-4 @ Km 7.15 - East Approaching (Access 1)

Page 24 of 38



Figure 7.7 Existing Road P28-4 @ Km 7.15 – West Approaching (Access 1)



Figure 7.8 Proposed Access 1 from Road P28-4 @ Km 7.15

The development will require a new access point, and approval will need to be obtained from NWDPWR. The respective internal road to the proposed development will also require upgrades to accommodate the proposed adjusted land use. The access point has sufficient sign distances on both approaches.

Table 7:6 Aristida PV - Access Road Summary

Access	Status	Access Upgrades on Road P28-4	Access Road Upgrades
Access 1	New Access	Full Upgrade	Full ±3.00 km

Most of the additional traffic generated from the Aristida PV Facility and associated grid infrastructure can be accommodated on the existing road network and include both normal and abnormal vehicles.

7.5 Design Considerations

Based on our recent discussions with the NWDPWR, new Land Use applications must be sent to their department for approval with the proposed new access position. As part of the application, the expected traffic during construction and the O&M phase, available sight distances including photographs and the affected stormwater structures are to be included. The Original Equipment Manufacturers (OEM) and the NWDPWR's minimum requirements will need to be considered during the design stage.

The access point from Road P28-4 falls within the jurisdiction of NWDPWR; their standard access requirement is based on TRH 17, TRH 4 and TRH 26. An example of the Gautrans – Typical Farm Access Detail is included in **Figure 7.10** below.

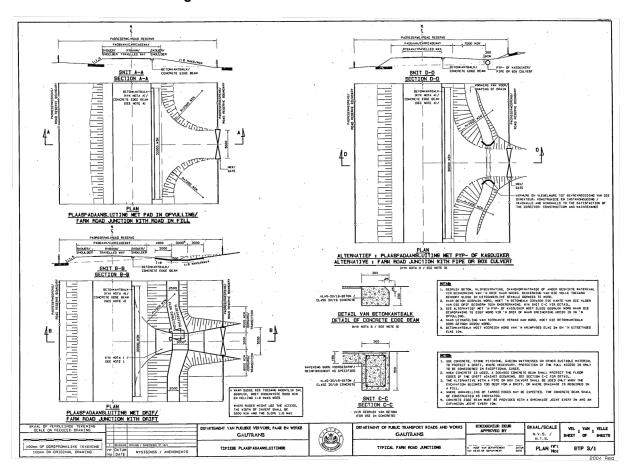


Figure 7.9 Typical Gautrans Intersection and Farm Access Detail

Typical cross-sections for gravel roads have been indicated in **Figure 7:12** below and need to take into account the minimum requirements from OEM's.

Aristida PV (PTY) LTD

SIVEST Civil Engineering Division

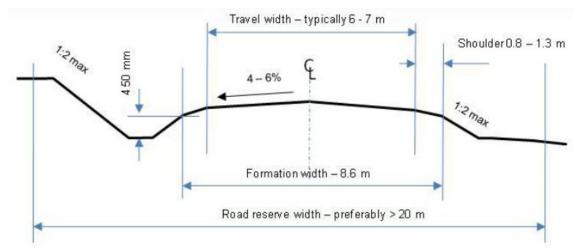


Figure 7.10 Typical Provincial Gravel Road Cross Section

The specific design considerations for this development are:

- o Reduction in vehicle speed.
- o Adequate law enforcement.
- Implementation of pedestrian safety initiatives.
- o Regular maintenance of farm fences and access cattle grids.
- Adequate road signage as per the latest South African Road Traffic Sign Manual (SARTSM) edition.
- o Possible use of approved dust suppressant techniques.
- Appropriate, timely and high-quality maintenance of existing gravel roads in terms of TRH20.
- Design and construction of new gravel roads in terms of TRH20.
- o Continuous engagement with OEM and Abnormal Load specialists; and
- Constant engagement with the North West Department of Public Works & Roads (NWDPWR).

However, we should note that the figures indicated above are indicative as many of the components are still at the design stage and will only be confirmed closer to the construction time.

8. INTERNAL LAYOUTS

The layout of the internal infrastructure is such that the environmental impact is kept to a minimum. We, therefore, propose that 'Access 3' to the Facility be considered (Refer to **Figure 8:1**).

All internal access roads should be designed to have a minimal impact on the environment and thus are in most cases, parallel to the contours to keep drainage line crossings to a minimum. The use of roads perpendicular to the contours for long sections should be avoided, as the risk of possible erosion is increased. Existing gravel roads should be considered in order to reduce the environmental impact.

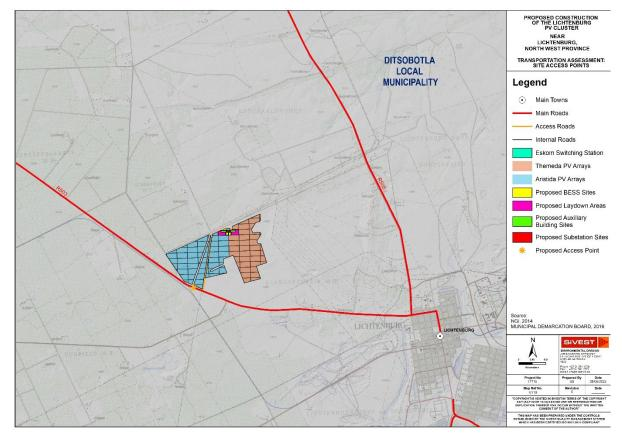


Figure 8.1 Aristida PV - Internal Layouts showing access point (in cyan)

An internal network of roads has been assumed to be in a traditional grid pattern formation and will mainly consist of 5m wide gravel roads. The roads will have a horizontal and vertical alignment to accommodate vehicles and, more specifically, vehicles intended to use these roads to deliver and maintain the PV equipment.

We recommend that all internal access roads take the PV facility stormwater management plan into account, where possible and applicable, to reduce potential erosion risks.

In addition, we recommend that all internal access roads are constructed according to *TRH20 – Unsealed Roads: Design Construction and Maintenance*. For this assessment, we have assumed that the in-situ material below the topsoil is of 'G7' quality and can be used as a suitable road subgrade material, followed by an imported 'Gravel Wearing Course' material.

A suitable geotechnical study will however be required at predesign stage to understand better the design limitations on the development, followed by a preliminary design to 'value' Engineer the project.

9. IMPACT RATING ASSESSMENT

The 'Impact Rating System' considers the nature, scale and duration of the effects on the environment, and whether such effects are positive (beneficial) or negative (detrimental). Each issue / impact is also assessed according to the project stages:

- Planning
- Construction
- Operation

Revision No. 1

Decommissioning

Page 28 of 38

A rating points-based system is applied to the potential environmental impacts and includes objective evaluations of the impact mitigation. These impacts can be found in **Figure 9.2** below.

In summary, all impacts were classified as 'Medium to Low' with a large majority of the impacts changing to 'Low' after implementing suitable mitigation measures. This rating applies to all alternatives considered.

9.1 Rating System Used to Classify Impacts

The rating system is applied to the potential impact on the receiving environment and includes an objective evaluation of the possible mitigation of the impact. Impacts have been consolidated into one (1) rating. In assessing the significance of each issue the following criteria (including an allocated point system) are used:

Table 9:1 Rating of Impacts Criteria

	ENVIRONMENTAL PARAMETER								
A brief o Water).	A brief description of the environmental aspect likely to be affected by the proposed activity (e.g. Surface Water).								
	ISSUE / IMPACT / ENVIRONMENTAL EFFECT / NATURE								
Include	a brief description of the impact of	the environmental parameter being assessed in the context of							
the proj	the project. This criterion includes a brief written statement of the environmental aspect being impacted by a particular action or activity (e.g., an oil spill in surface water).								
		EXTENT (E)							
This is defined as the area over which the impact will be expressed. Typically, the severity and significance of an impact have different scales and as such bracketing ranges are often required. This is often useful during the detailed assessment of a project in terms of further defining the determined.									
1	1 Site The impact will only affect the site								
Local/district Will affect the local area or district									
3	Province/region	Will affect the entire province or region							
4	4 International and National Will affect the entire country								
	PROBABILITY (P)								
This de	This describes the chance of occurrence of an impact								
1	Unlikely	The chance of the impact occurring is extremely low (Less than a 25% chance of occurrence).							
2	Possible	The impact may occur (Between a 25% to 50% chance of occurrence).							
3	Probable	The impact will likely occur (Between a 50% to 75% chance of occurrence).							
4	Definite	The impact will certainly occur (With greater than a 75% chance of occurrence).							
	REVERSIBILITY (R)								
	This describes the degree to which an impact on an environmental parameter can be successfully reversed upon completion of the proposed activity.								
1	Completely reversible	The impact is reversible with the implementation of minor mitigation measures							
2	2 Partly reversible The impact is partly reversible but more intense mitigation measures are required.								

3	Barely reversible	The impact is unlikely to be reversed even with intense mitigation measures.
4	Irreversible	The impact is irreversible and no mitigation measures exist.
	IRREPLACEA	ABLE LOSS OF RESOURCES (L)
This o	ty.	rces will be irreplaceably lost as a result of a proposed
1	No loss of resources.	The impact will not result in the loss of any resources.
2	Marginal loss of resource	The impact will result in marginal loss of resources.
3	Significant loss of resources	The impact will result in a significant loss of resources.
4	Complete loss of resources	The impact results in a complete loss of all resources.
		DURATION (D)
	describes the duration of the impact ne of the impact as a result of the pro	s on the environmental parameter. Duration indicates the oposed activity.
		The impact and its effects will either disappear with
		mitigation or will be mitigated through a natural process in
		a span shorter than the construction phase $(0 - 1 \text{ years})$,
1	Short term	or the impact and its effects will last for the period of a
		relatively short construction period and a limited recovery
		time after construction, thereafter it will be
		entirely negated (0 – 2 years).
2	Medium term	The impact and its effects will continue or last for some time after the construction phase but will be mitigated by direct human action or by natural processes thereafter (2 – 10 years).
		The impact and its effects will continue or last for the
_		entire operational life of the development but will be
3	Long term	mitigated by direct human action or by natural processes
		thereafter (10 – 50 years).
		The only class of impact will be non-transitory. Mitigation
		either by man or natural process will not occur in such a
4	Permanent	way or such a period that the impact can be considered
		transient
		(Indefinite).
	INTEN	SITY / MAGNITUDE (I / M)
	ribes the severity of an impact (i.e. m permanently or temporarily).	whether the impact can alter the functionality or quality of a
1	Low	Impact affects the quality, use and integrity of the system/component in a way that is barely perceptible.
		Impact alters the quality, use and integrity of the
		system/component but the system / component continues
2	Medium	to function in a moderately modified way and maintains
		general integrity (some impact on integrity).
		The impact affects the continued viability of the
		system/component, and the quality, use, integrity and
3	High	functionality of the system or component is severely
		impaired and may temporarily cease. High costs of
		, , ,,

Aristida PV (PTY) LTD

SIVEST Civil Engineering Division

		rehabilitation and remediation.					
4	Very high	The impact affects the continued viability of the system/component and the quality, use, integrity and functionality of the system or component permanently ceases and is irreversibly impaired (system collapse). Rehabilitation and remediation are often impossible. If possible rehabilitation and remediation are often unfeasible due to the extremely high costs of rehabilitation and remediation.					
	CICNIEICANCE (C)						

SIGNIFICANCE (S)

Significance is determined through a synthesis of impact characteristics. Significance is an indication of the importance of the impact in terms of both physical extent and time scale, and therefore indicates the level of mitigation required. This describes the significance of the impact on the environmental parameter. The calculation of the significance of an impact uses the following formula:

Significance = (Extent + probability + reversibility + irreplaceability + duration) x magnitude/intensity.

The summation of the different criteria will produce a non-weighted value. By multiplying this value with the magnitude/intensity, the resultant value acquires a weighted characteristic which can be measured and assigned a significance rating.

Points	Impact Significance Rating	Description
5 to 23	Negative Low impact	The anticipated impact will have negligible negative effects and will require little to no mitigation.
5 to 23	Positive Low impact	The anticipated impact will have minor positive effects.
24 to 42	Negative Medium impact	The anticipated impact will have moderate negative effects and will require moderate mitigation measures.
24 to 42	Positive Medium impact	The anticipated impact will have moderately positive effects.
43 to 61	Negative High impact	The anticipated impact will have significant effects and will require significant mitigation measures to achieve an acceptable level of impact.
43 to 61	Positive High impact	The anticipated impact will have significant positive effects.
62 to 80	Negative Very high impact	The anticipated impact will have highly significant effects and are unlikely to be able to be mitigated adequately. These impacts could be considered "fatal flaws".
62 to 80	Positive Very high impact	The anticipated impact will have highly significant positive effects.

Table 9:2 Aristida PV – Impact Rating Table

				AF	RIST	ΊDΑ	PV	FAC	ILITY	•															
				ENV				L SIG		CANCE N	RECOMMENDED MITIGATION MEASURES		ENVIRONMENTAL SIGNIFICANCE AFTER MITIGATION												
ENVIRONMENTAL PARAMETER	ISSUE / IMPACT / ENVIRONMENTAL EFFECT/ NATURE		Р	R	L	D	I/ M	TOTAL	STATUS (+ OR -)				Р	R	L	D	I	/		STATUS (+ OR -)	s				
Construction Phase																									
	Increase in Traffic	2	4	1	2	1	3	30	-	Medium	 Ensure staff transport is done in the 'off peak' periods and by bus, if possible Stagger material, component, and abnormal loads delivery. 	2	4	1	2	1	2	2 2	20	-	Low				
Additional Traffic Generation	Increase of Incidents with pedestrians and livestock ditional Traffic Generation Increase in Dust from gravel roads		3	2	4	1	2	24	-	Medium	Upgrade of existing / new access points. Reduction in the speed of vehicles. Adequate enforcement of the law. Implementation of pedestrian safety initiatives. Regular maintenance of farm fences & access cattle grids.	2	3	2	4	1	1	1	12	-	Low				
			3	2	2	1	2	20	-	Low	Upgrade of existing / new access point. Reduction in the speed of the vehicles. Construction of gravel roads in terms of TRH20. Implement a road maintenance program under the auspices of the respective transport department. Possible use of approved dust suppressant techniques	2	3	2	2	1	2	2 2	20	-	Low				
	Increase in Road Maintenance	2	3	2	2	2	2	22	-	Low	Implement a road maintenance program under the auspices of the respective transport department.	2	3	2	2	1	2	2 2	20	-	Low				
Abnormal Loads	Additional Abnormal Loads	3	3	1	2	1	1	10	-	Low	Ensure abnormal vehicles travel to and from the proposed development in the 'off peak' periods or stagger delivery. Adequate enforcement of the law.	3	2	1	2	1	1	(9	-	Low				
Internal Access Roads	Increase in Dust from gravel roads	1	4	1	1	1	2	16	-	Low	 Enforce a maximum speed limit on the development. Appropriate, timely and high-quality maintenance required in terms of TRH20. Possible use of approved dust suppressant techniques. 	1	3	1	1	1	2	2 1	14	-	Low				
	New / Larger Access points	1	4	1	2	1	1	9	-	Low	 Adequate road signage according to the SARTSM. Approval from the respective roads department. 	1	4	1	2	1	1	,	9	-	Low				
Operational Phase																									

Aristida PV (PTY) LTD

SIVEST Civil Engineering Division

Aristida PV – Transportation Study

Revision No. 1 AUGUST 2022 Page 32 of 38

	Increase in Traffic	2	1	1	2	3	1	9	-	Low	The increase in traffic for this phase of the development is negligible and will not have a significant impact.	2	1	1	2	3	1	9	-	Low
Additional Traffic Generation	Increase of Incidents with pedestrians and livestock	2	1	1	2	3	1	9	-	Low	The increase in traffic for this phase of the development is negligible and will not have a significant impact.	2	1	1	2	3	1	9	-	Low
Additional Hamic Generation	Increase in Dust from gravel roads	2	1	1	2	3	1	9	-	Low	The increase in traffic for this phase of the development is negligible and will not have a significant impact.	2	1	1	2	3	1	9	-	Low
	Increase in Road Maintenance	2	1	1	2	3	1	9	-	Low	The increase in traffic for this phase of the development is negligible and will not have a significant impact.	2	1	1	2	3	1	9	-	Low
Abnormal Loads	Additional Abnormal Loads	3	1	1	2	3	1	10	-	Low	The increase in traffic for this phase of the development is negligible and will not have a significant impact.	3	1	1	2	3	1	10	-	Low
Internal Access Roads	New / Larger Access points	1	1	1	2	3	1	8	-	Low	 Adequate road signage according to the SARTSM. Approval from the respective roads department. 	1	1	1	2	3	1	8	-	Low
Decommissioning Phase																				
	Increase in Traffic	2	4	1	2	1	3	30	-	Medium	Ensure staff transport is done in the 'off peak' periods and by bus. Stagger material, component, and abnormal loads delivery.	2	4	1	2	1	2	20	-	Low
	Increase of Incidents with pedestrians and livestock	2	3	2	4	1	2	24	-	Medium	Reduction in the speed of vehicles. Adequate enforcement of the law. Implementation of pedestrian safety initiatives Regular maintenance of farm fences & access cattle grids.	2	3	2	4	1	1	12	-	Low
Additional Traffic Generation	Increase in Dust from gravel roads	2	3	2	2	1	2	20	-	Low	Reduction in the speed of the vehicles. Appropriate, timely and high-quality maintenance required in terms of TRH20. Possible use of approved dust suppressant techniques. Implement a road maintenance program under the auspices of the respective transport department.	2	3	2	2	1	2	20	-	Low
	Increase in Road Maintenance	2	3	2	2	2	2	22	-	Low	Implement a road maintenance program under the auspices of the respective transport department.	2	3	2	2	1	2	20	-	Low
Abnormal Loads	Additional Abnormal Loads	3	2	1	2	1	1	9	-	Low	Ensure abnormal vehicles travel to and from the proposed development in the 'off peak' periods or stagger delivery. Adequate enforcement of the law.	3	2	1	2	1	1	9	-	Low
Internal Access Roads	Increase in Dust from gravel roads	1	4	1	1	1	1	8	-	Low	• Enforce a maximum speed limit on the development.• Appropriate, timely and high-quality maintenance required in terms of TRH20.• Possible use of approved dust suppressant techniques.	1	3	1	1	1	2	14	-	Low
	New / Larger Access points	1	4	1	2	1	1	9	-	Low	 Adequate road signage according to the SARTSM. Approval from the respective roads department. 	1	4	1	2	1	1	9	-	Low

Aristida PV (PTY) LTD
SIVEST Civil Engineering Division

Aristida PV – Transportation Study

Cumulative																				
	Increase in Traffic	2	4	1	2	1	4	40	-	Medium	Ensure a large portion of vehicles travelling to and from the proposed development travels in the 'off peak' periods or by bus. Coordination between all developers in the area.	2	4	1	2	1	3	30	-	Medium
Additional Traffic Consention	Increase of Incidents with pedestrians and livestock	2	3	2	4	1	3	36	-	Medium	Reduction in the speed of vehicles. Adequate enforcement of the law. Implementation of pedestrian safety initiatives. Regular maintenance of farm fences, and access cattle grids. Coordination between all developers in the area.	2	3	2	4	1	2	24	-	Medium
Additional Traffic Generation	Increase in Dust from gravel roads	2	3	2	2	1	4	40	-	Medium	Reduction in the speed of the vehicles. Construction of gravel roads in terms of TRH20. Implement a road maintenance program under the auspices of the respective transport department. Possible use of approved dust suppressant techniques. Coordination between all developers in the area.	2	3	2	2	1	2	20	-	Low
	Increase in Road Maintenance	2	3	2	2	2	2	22	-	Low	Implement a road maintenance program under the auspices of the respective transport department. Coordination between all developers in the area.	2	3	2	2	2	2	22	1	Low
Abnormal Loads	Additional Abnormal Loads	3	3	1	2	1	4	40	-	Medium	Ensure abnormal vehicles travel to and from the proposed development in the 'off peak' periods. Adequate enforcement of the law. Coordination between all developers in the area.	3	2	1	2	1	2	18	-	Low
Internal Access Roads	Increase in Dust from gravel roads	1	4	1	1	1	3	24	-	Medium	Enforce a maximum speed limit on the development. Appropriate, timely and high-quality maintenance required in terms of TRH20. Possible use of approved dust suppressant techniques.	1	3	1	1	1	2	14	-	Low
	New / Larger Access points	1	4	1	2	1	2	18	-	Low	Adequate road signage according to the SARTSM. Approval from the respective roads department.	1	4	1	2	1	1	9	-	Low

Aristida PV (PTY) LTD

SIVEST Civil Engineering Division

Aristida PV – Transportation Study

10. CUMULATIVE IMPACT ASSESSMENT

SiVEST undertook every effort to obtain the information (including specialist studies, BA / EIA / Scoping and EMPr Reports) for the surrounding developments within 35 km of the proposed PV facility and associated grid infrastructure, however many of the documents are not currently, publicly available. To this extent, the information that could be obtained from the surroundings, and planned renewable energy developments were considered as part of the cumulative impact assessment. Fourteen (14) renewable energy projects were identified within a 35 km radius of the proposed development as shown in **Table 10.1** below. The renewable energy developments considered as part of this Transportation Study are as follows:

Table 10:1 Proposed Renewable Energy developments within a 35 km radius.

Applicant	Project	Technology	Capacity	Status of Application / Development
Verbena PV (Pty) Ltd	Verbena PV	Solar	120 MW	EIA Process underway
Hillardia PV (Pty) Ltd	Hillardia PV	Solar	120 MW	EIA Process underway
Themeda PV (Pty) Ltd	Themeda PV	Solar	120 MW	EIA Process underway
Aristida PV (Pty) Ltd	Aristida PV	Solar	120 MW	EIA Process underway
Euphorbia PV (Pty) Ltd	Euphorbia PV	Solar	120 MW	EIA Process underway
Abo Wind Lichtenburg 2 PV (Pty) Ltd	Lichtenburg 2 Solar Energy Facility	Solar	100 MW	Unknown
Biotherm Energy (Pty) Ltd	The 75MW Tlisitseng PV1 SEF	Solar	75 MW	Unknown
Barleria PV (Pty) LTD	Barleria PV	Solar	75 MW	Pending Decision
Dicoma PV (Pty) LTD	Dicoma PV	Solar	75 MW	Pending Decision
Setaria PV (Pty) LTD	Setaria PV	Solar	75 MW	Pending Decision
Abo Wind Lichtenburg 1 PV (Pty) Ltd	Lichtenburg 1 Solar PV	Solar ¹	100 MW	Unknown
Acsa PV	Bloemfontein Airport	Unknown	Unknown	Unknown
Hibernia Solar (Pty) Ltd	Hibernia Solar Energy Facility	Unknown	Unknown	Unknown
Megawatt One Photovoltaic (Pty) Ltd	Hibernia Solar Energy Facility	Unknown	Unknown	Unknown
Batloung Baga Shole Power Company	Unknown	Solar	64 MW	Unknown

The information obtained for other planned renewable energy developments in the surroundings is indicated in **Figure 10.1** below.

Aristida PV (PTY) LTD

SIVEST Civil Engineering Division

¹ The DFFE dataset indicates this project as onshore wind, however, in the technology status it is indicated as Solar PV. It is assumed that it is Solar PV.

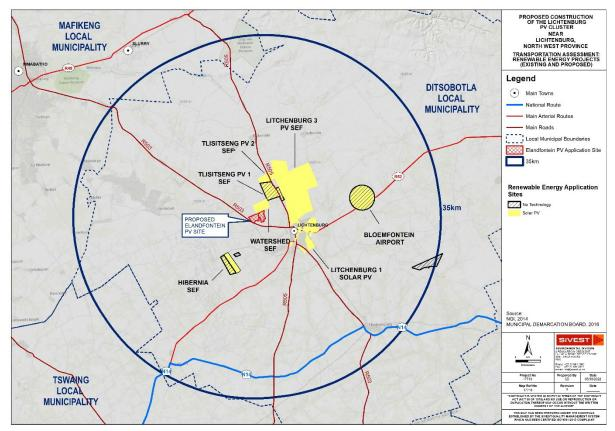


Figure 10.1 Proposed Renewable Energy Developments within a 35km radius

Based on the above, this Transportation Study has considered the cumulative impacts, which were further assessed in **Section 9** above.

11. COMPARATIVE ASSESSMENT OF ALTERNATIVES

No alternatives have been provided.

12. CONCLUSIONS AND IMPACT STATEMENT

The main objective of the 'Transportation Study' is to determine the impact/s the proposed Aristida PV Facility development will have on the immediate and greater area concerning transportation. The proposed development is located in a rural part of the North West Province, with the existing road network providing access to the development. Several other renewable energy developments have already been completed or are in the process of being completed in the immediate area.

The construction phase for this development will typically generate the highest number of additional vehicles. Of these additional vehicles, \pm 23 trips / hour will occur in the morning and afternoon outside of the peak period, while \pm 2 trips / hour will occur during the midday peak for construction material and abnormal loads. The impact will, however, be temporary and is considered to be nominal if adequately mitigated. During the operation phase, the facility will be expected to accommodate \pm 50 employees and generate an additional \pm 20 trips / day in the morning and afternoon peak period. This impact is considered to be nominal.

- In conclusion;
 - The proposed access point from Road P28-4 has a sufficient sight distance of > 350 m, is not located within and / or near any drainage lines,
 - Access upgrades on Road P28-4 will be required at the access point.

Aristida PV (PTY) LTD

SIVEST Civil Engineering Division

- Access road upgrades between the access position on Road P28-4 and the development will be required.
- The access position upgrades on Road P28-4 require approval and a wayleave application from the North West Department of Public Works & Roads (NWDPWR) before work commences.
- Mitigation measures to be included in the construction phase:
 - As far as practically possible, ensure staff transport is done in the 'Off Peak' period and by bus to reduce impact in the peak periods.
 - Stagger material, component, and abnormal load deliveries.
 - According to the South African Road Traffic Sign Manual (SARTSM),
 Adequate road signage on all external roads carrying development traffic.
 - Reduction in the speed of vehicles.
 - Adequate enforcement of the law.
 - Implementation of pedestrian safety initiatives.
 - Regular maintenance of farm fences & access cattle grids.
 - Construction of gravel roads in terms of Technical Recommendations for Highways (TRH20).
 - Implement a road maintenance program under the auspices of the respective transport department; and
 - Possible use of approved dust suppressant techniques.
- A more comprehensive route analysis should be completed before construction to better understand the works required and the potential risks.
- No fatal flaws or preferences were identified for any proposed site alternatives, construction laydown areas, substation locations or Power line routes.

Impact Statement;

Concerning this report, associated assessment and the findings made within, it is SiVEST's opinion that the Aristida PV and associated grid infrastructure will have a nominal impact on the existing traffic network. The project is therefore deemed acceptable from a transport perspective, provided the recommendations and mitigation measures in this report are implemented. Hence, Environmental Authorisation (EA) should be granted for the EIA application.

13. REFERENCES

KZN Transport - Concrete Causeway Details (1996)

South African National Roads Agency Limited – Drainage Manual (5th Edition)

American Association of State Highway Transportation Officials - Guidelines for Geometric Design of Very Low-Volume Local Roads (ADT \leq 400) (2001)

Technical Recommendations for Highways (TRH11) – Guidelines for Granting of Exemption Permits for the Conveyance of Abnormal Loads and for other Events on Public Roads (7th Edition - 2000)

Technical Recommendations for Highways (TRH17) – Geometric Design of Rural Roads (1988)

Technical Recommendations for Highways (DRAFT-TRH20) – *Unsealed Roads: Design, Construction and Maintenance (2013)*

Technical Recommendations for Highways (TRH26) – South African Road Classification and Access Management Manual (2012)

APPENDIX A: SPECIALIST CURRICULUM VITAE



Merchandt Le Maitre

Name Merchandt Le Maitre

Profession Civil Engineer

Name of Firm SiVEST SA (Pty) Ltd

Present Appointment Divisional Manager: Civil Engineering Division

Years with Firm 17 Years

Date of Birth 25 September 1982, Johannesburg, South Africa

ID Number 820925 5037 086

Nationality South African

Education

University of Johannesburg (2006)

University of South Africa (2016)

Professional Qualifications

N Dip: Civil Engineering

• B Tech: Civil Engineering (Water)

Pr.Tech.Eng. (Reg. No. 2018300094)

Membership in Professional Societies

Engineering Council of South Africa (ECSA) – Pr Tech Eng; (Reg N° 2018300094)

South African Institute of Civil Engineers (SAICE)

South African Wind Energy Associations (SAWEA)

Employment Record

Nov 2020 – present SiVEST SA (PTY) LTD: Divisional Manager

May 2004 – Oct 2020 SiVEST SA (PTY) LTD: Senior Civil Engineering Technician

Jan 2004 – April 2004 Con Roux Zambia - Junior Foreman
Dec 2002 – Dec 2003 Neda Engineering - Vacation Work

Language Proficiency

LANGUAGE	SPEAK	READ	WRITE
English	Fluent	Fluent	Fluent
Afrikaans	Fluent	Fluent	Fluent

Years of Working Experience: <u>17</u>



SiVEST

CURRICULUM VITAE

Merchandt Le Maitre

Countries of Work Experience

- South Africa
- Swaziland
- Zambia
- Kenva
- Namibia

Fields of Expertise

- Bulk Services Studies
- Feasibility Studies
- Service Reports
- Infrastructure Design
- Contract Documentation & Procurement
- Contract Administration
- Procurement and Construction Monitoring

Overview

Merchandt joined SiVEST as a student Civil Engineering Technician in 2004 to which he received a company bursary to complete his studies and join the company permanently thereafter. Since joining permanently he has been actively involved in numerous township projects and associated infrastructure projects.

A summary of the experience in each field is indicated below:

Roads & Stormwater

Design, Implement & Contract Administration:

- Provincial Road Intersections (Class 2 Roads)
- Municipal Roads (Class 3-5 Roads)
- Residential & Industrial Township services
- Bulk Stormwater Infrastructure

Hydrology

- Attenuation Reports
- Flood Inundation Assessments / Floodline Reports
- Stormwater Management Reports
- Stormwater Assessments / Investigations
- Roof Gutter & Down Pipe Design / Assessments / Reports

Water & Sanitation

Design, Implement & Contract Administration:

- Water supply lines including Bulk Water
- Water pump stations
- Sanitation networks including Outfall Sewers
- Sewer pump stations
- Farm Irrigation Network

Renewable Energy

- Transportation Impact Assessments
- Water Demand Assessments
- Glint & Glare Assessments
- Stormwater Management Reports



Merchandt Le Maitre

• Preliminary Engineering Reports & Designs

Projects Experience (by Sector)

TOWNSHIP SERVICES

- Tijger Valley Extension 10, 20, 21, 22, 23, 27, 38-44, 72, 105-113, 19, 62, 103, 104, 34, 35, 36, 123 etc.
 Design, Procurement, Contract Administration and Monitoring.
- Derdepoort Extension 181- Design, Procurement, Contract Administration and Monitoring.
- Project Springbok, Sasolburg Design, Procurement, Contract Administration and Monitoring.
- Arcadia Extension 11 Design, Procurement, Contract Administration and Monitoring.
- Lakeside Erf 181- Design, Procurement, Contract Administration and Monitoring.
- Longmeadow Extension 10, 11 & 12 Design, Procurement, Contract Administration and Monitoring.
- Bushwillow Estate Design, Procurement, Contract Administration and Monitoring.
- Forum Homini Draughting Monitoring of Dam Spillway construction & sewer reticulation.
- Longmeadow Extension 7, 8, 9, 10, 11, 12 Township services and design of earth retaining wall.
- Lakeside Erf 181 Design and supervision of Township Services including Attenuation facilities.
- Mbabane Kingdom Hall Bulk earthworks and road Design, Procurement, Contract Administration and Monitoring.
- Kungwini Bulk Water Draughting and supervision of a Steel Bulk Water Supply Pipe.
- Mooikloof Booster Station Design and supervision of a water booster pump facility...
- PTN 2 of 148 Athol Compiling and analysis Stormwater Assessment.
- Mooibosch Development Compiling of Services reports and Floodline Determination.
- Hazeldean Extension 39 Design and supervision of Township Services.
- Hazeldean Retirement Design of Township Services.
- Kungwini Collector Sewer Design of Collector Sewer.
- Maroeladal Extension 9 Design and compilation of Services Report.
- Hazeldean Oukraal Design of Township Services
- Hazeldean Business Park Design and compilation of Services Reports.
- Erf 181 Derdepoort Design and compilation of Services Reports and preliminary design of Provincial Intersection.
- Erf 92 Edenburg Floodline Determination and design and compilation of the Services reports.
- Longmeadow Extension 12 Stormwater Design of Stormwater Reticulation.
- Astral Foods Design, Procurement, Contract Administration and Monitoring of civil services.
- Eastgate Solar Roof Glint & Glare Assessment
- Cotton Gin Mpumalanga Design & Procure all services

ROADS & INTERSECTION DESIGN

- D631 Intersection Design, Wayleave Approval, Procurement, Contract Administration and Monitoring.
- D36 Intersection & Road Widening Design, Wayleave Approval, Procurement.
- K34 Intersection Design, Wayleave Approval, Procurement, Contract Administration and Monitoring.
- K101 Intersection Design, Wayleave Approval.
- Justice Mahomed, University, Walton Jameson Rd Intersection Design, Wayleave Approval.
- Cedar Road West Design, Wayleave Approval, Procurement, Contract Administration and Monitoring.
- Brikor Design of New Intersection.
- New Zealand Embassy Design of Intersection.
- East Point Game Design, Wayleave Approval, Procurement, Contract Administration and Monitoring.

HYDROLOGY AND STORMWATER

Hazeldean Floodline - Data collection, Flood determination and compilation.



Merchandt Le Maitre

- Gautrain Railway Stormwater Management Design and compile stormwater management and attenuation facilities.
- Stormwater Modelling for Project Springbok Attenuation of hazardous material in stormwater system.
- Sappi Ngodwana Floodline Data collection, Flood determination and compilation. This floodline included cognisance of the Ngodwana dam.
- Irene Mall Stormwater Management Accommodation of the Post Development stormwater flow through an existing township / suburb.
- Loftus Park Stormwater Management Accommodation of the Post Development stormwater flow through an existing township / suburb.
- Pienaars River Floodline Modelling Modelling of the river through two future Class 1 & 3 road bridge structures.
- Renewable Energy Stormwater Management A number of Management Plans for the Renewable Energy sector has been completed.
- Longmeadow Extension 10 (Pick & Pay) Design and compilation of Stormwater Management report.
- Erf 4173 Peter Place Floodline Determination.
- Irene Mall Township Design of Township Services and Stormwater Management.
- Mitsubishi McCarthy Midrand Design and compilation of Stormwater Management report.
- Isago @ N12 Floodline Determination.
- Innoland Floodline Determination.
- Lot 204 Edenburg Floodline Determination
- Erf 90 Douglasdale Floodline Determination.
- PTN 35 Houtkoppen Floodline Determination.
- Erf 4173 Peter Place Floodline Determination.
- Hyde Close Floodline Floodline Determination.
- Chartwell Floodline Floodline Determination
- Hyundai East Rand Roof Gutter & Down Pipe design
- Oilifants River Floodline Determination

WATER TRANSFER / RETICULATION AND SANITATION COLLECTORS / OUTFALLS

- Bojanala Platinum District Municipality Water & Sanitation Bulk Master Planning.
- Hazeldean Development Bulk Water Supply & Collector Sewer Design, Procurement, Contract Administration and Monitoring.
- Mamba Kingdom Bulk Water Analysis.
- Lesedi Local Municipality Bulk Water Design, Wayleave Approval, Procurement, Contract Administration and Monitoring.
- NEF Tomato Paste Project Design of Farm Irrigation Network

RENEWABLE ENERGY

- Dyansons Klip 5 Stormwater Management Report
- De Aar Solar Stormwater Management Report
- Droogfontein Solar Stormwater Management Report
- Mierdam Solar Stormwater Management Report
- Prieska

 Stormwater Management Report
- Hoekplaas Stormwater Management Report
- Noupoort WEF Stormwater Management Report
- Copperton PV Stormwater Management Report
- Klipgats PV Stormwater Management Report
- Tooverberg Wind Energy Facility Transportation Impact Assessment & Water Demand Assessment
- Umsobomvu Solar Energy Transportation Impact Assessment
- Prieska Solar Energy Transportation Impact Assessment Amendment
- Droogfontein Solar Energy Transportation Impact Assessment Amendment



Merchandt Le Maitre

- Loeriesfontein Solar Energy Transportation Impact Assessment Amendment
- Koeris WEF Transportation Impact Assessment Amendment
- East Gate Shopping Centre Glint & Glare Assessment
- Oya Energy Glint & Glare Assessment
- Yemaya Glint & Glare Assessment
- Beaufort West WEF Preliminary Engineering Design
- Heuweltjies WEF Transportation Study
- Kraaltjies WEF Transportation Study
- Koup 1 & 2 Transportation Study
- Grootegeluk Solar Project Transportation Study
- Renewstable Swakopmund Glint & Glare Assessment
- Several projects are Confidential as they are not yet in the public domain and hence have not been
 included in the list above.

OTHER

- Project Springbok Design of Services and Railway Siding.
- Phalaborwa Mining Company Preliminary Design of Bulk Water feed and Railway Line.
- Kansanshi Copper Mine, Zambia Junior Site Foreman.
- Final QC for Sasol Secunda.
- NDT testing MMC Nelspruit, Global Forest Products Sabie.
- Boiler inspections and preliminary design MMC Nelspruit, Global Forest Products, TSB Malelane.

Computer Skills

- AutoCAD Civil 3D
- AutoCAD Storm and Sanitary Analysis
- Microsoft Office
- Microsoft Project
- TechnoCAD
 - o Surfmate
 - o Roadmate
 - o Pipemate
 - Watermate
- AutoTURN (Vehicle Turning Simulation Software)
- RiverCAD
- HecRAS
 - o 1D Flood Modelling
 - o 2D Flood Modelling



APPENDIX B: SPECIALIST DECLARATION



DETAILS OF THE SPECIALIST, DECLARATION OF INTEREST AND UNDERTAKING UNDER OATH

	(For official use only)
File Reference Number:	
NEAS Reference Number:	DEA/EIA/
Date Received:	

Application for authorisation in terms of the National Environmental Management Act, Act No. 107 of 1998, as amended and the Environmental Impact Assessment (EIA) Regulations, 2014, as amended (the Regulations)

PROJECT TITLE

PROPOSED ARISTIDA PV IN THE NORTH WEST PROVINCE

Kindly note the following:

- 1. This form must always be used for applications that must be subjected to Basic Assessment or Scoping & Environmental Impact Reporting where this Department is the Competent Authority.
- 2. This form is current as of 01 September 2018. It is the responsibility of the Applicant / Environmental Assessment Practitioner (EAP) to ascertain whether subsequent versions of the form have been published or produced by the Competent Authority. The latest available Departmental templates are available at https://www.environment.gov.za/documents/forms.
- 3. A copy of this form containing original signatures must be appended to all Draft and Final Reports submitted to the department for consideration.
- 4. All documentation delivered to the physical address contained in this form must be delivered during the official Departmental Officer Hours which is visible on the Departmental gate.
- All EIA related documents (includes application forms, reports or any EIA related submissions) that are faxed; emailed; delivered to Security or placed in the Departmental Tender Box will not be accepted, only hardcopy submissions are accepted.

Departmental Details

Postal address:

Department of Environmental Affairs

Attention: Chief Director: Integrated Environmental Authorisations

Private Bag X447

Pretoria 0001

Physical address:

Department of Environmental Affairs

Attention: Chief Director: Integrated Environmental Authorisations

Environment House 473 Steve Biko Road

Arcadia

Queries must be directed to the Directorate: Coordination, Strategic Planning and Support at:

Email: EIAAdmin@environment.gov.za

1. SPECIALIST INFORMATION

SIVEST SA (PTY) LTD Specialist Company Name: **B-BBEE** Contribution level (indicate 1 Percentage 2 100% Procurement to 8 or non-compliant) recognition MERCHANDT LE MAITRE Specialist name: Specialist Qualifications: B TECH - CIVIL ENGINEER Professional ECSA (PR TECH ENG No: 2018300094) affiliation/registration: Physical address: LOFTUS PARK, BUILDING A. 5TH FLOOR, 416 KIRKNESS STR. ARCADIA, PRETORIA PO BOX 2921, RIVONIA Postal address: Postal code: Cell: 072 435 8497 2128 Telephone: 011 798 0600 011 803 7272 Fax: E-mail: MERCHANDTM@SIVEST.CO.ZA

2. DECLARATION BY THE SPECIALIST

I, MERCHANDT LE MAITRE, declare that -

- I act as the independent specialist in this application;
- I will perform the work relating to the application in an objective manner, even if this results in views and findings that are not favourable to the applicant;
- I declare that there are no circumstances that may compromise my objectivity in performing such work;
- I have expertise in conducting the specialist report relevant to this application, including knowledge of the Act, Regulations and any guidelines that have relevance to the proposed activity;
- I will comply with the Act, Regulations and all other applicable legislation;
- I have no, and will not engage in, conflicting interests in the undertaking of the activity;
- I undertake to disclose to the applicant and the competent authority all material information in my possession that
 reasonably has or may have the potential of influencing any decision to be taken with respect to the application by
 the competent authority; and the objectivity of any report, plan or document to be prepared by myself for
 submission to the competent authority;
- all the particulars furnished by me in this form are true and correct; and
- I realise that a false declaration is an offence in terms of regulation 48 and is punishable in terms of section 24F of the Act.

Signature of the Specialist		
SIVEST SA (PTY) LTD		
Name of Company:		

12[™] JULY 2022

Milt

Date

3. UNDERTAKING UNDER OATH/ AFFIRMATION

I, MERCHANDT LE MAITRE, swear under oath / affirm that all the information submitted or to be submitted for the
purposes of this application is true and correct.
Welte
Signature of the Specialist
SIVEST SA(PTY) LTD
Name of Company
11 [™] JULY 2022
Date
Signature of the Commissioner of Oaths
Date



SiVEST Civil Engineering Division

Loftus Park, Building A, 5th Floor 416 Kirkness Street, Arcadia, Pretoria. P O Box 2921, Johannesburg. 2000 Gauteng. South Africa

Tel + 27 11 798 0600 Fax +27 11 803 7272

Email info@sivest.co.za www.sivest.co.za

Contact Person: Merchandt Le Maitre

Email: merchandtm@sivest.co.za