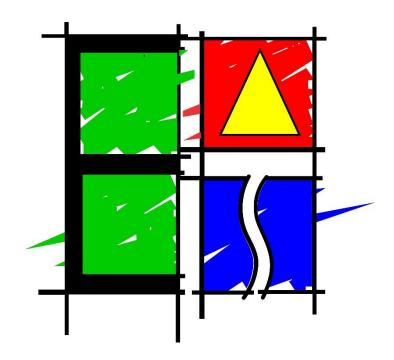
Quantum Foods Eggland: Ecological Assessment Report (Basic Assessment)



Report Prepared by: Engineering Advice & Services (Pty) Ltd

EAS Project Number: 1752

28 January 2020

Quantum Foods Eggland: Ecological Assessment Report (Basic Assessment)

Prepared for:
Quantum Foods Pty Ltd

Prepared by: Engineering Advice & Services (Pty) Ltd

73 Heugh Road, Walmer, Port Elizabeth, 6013 Tel: +27 (0) 41 581 2421 Fax: +27 (0) 86 683 9899

EAS Project Number: 1752

28 January 2020

This Report has been prepared by Engineering Advice and Services, with all reasonable skill, care and diligence within the terms of the contract with the client, incorporating our standard terms and conditions of business and taking into account the resources devoted to it by agreement with the client. EAS disclaims any responsibility to the client and others in respect of any matters outside of the scope of the above.

This report is exclusive to the client and the described project. EAS accepts no responsibility of whatsoever nature to third parties to whom this Report, or any part thereof, is made known. Any such persons or parties rely on the report at their own risk.

Compiled by:

Name	Company	Email		
Mr Jamie Pote (Ecology)	Engineering Advice & Services (Ecology)	jamiep@easpe.co.za		
Mr Kurt Wicht	Engineering Advice & Services (Botany/GIS)	kurtw@easpe.co.za		
EAS Ref: F:\1700-1799\1752\Environ	mental\Reports\Biophysical Reports\1752 - Eggland- draft BA E	cological Assessment Report (28 Jan		
2020).docx				

Table of Contents

1	INTRODUC	CTION & BACKGROUND	6
	1.1 Bac	kground	6
	1.1.1	Basic Assessment for Future Expansion – Additional Chicken Houses	6
	1.2 Met	hodology and Approach	7
	•	islation Framework	
	1.4 Syst	tematic Planning Frameworks and Biodiversity Features	9
	1.4.1	Vegetation of Southern Africa (VEGMAP)	
	1.4.2	National Biodiversity Assessment (NBA)	
	1.4.3 1.4.4	Eastern Cape Biodiversity Conservation Plan (ECBCP)	
	1.4.5	Garden Route Biodiversity Sector Plan (GRBSP)	
	1.4.6	Rivers and Wetlands	
	1.5 Impl	lications of Systematic Planning frameworks	13
		tematic Planning Maps	
2	DESCRIPT	TION OF THE TERRESTRIAL ENVIRONMENT	21
	2.1 Site	Locality	21
		nmary of Terrestrial Environment	
		logical Processes	
	2.4 On-	site Vegetation, Flora and Mapped Sensitivity	
	2.4.1	Proposed new chicken houses	
	2.4.2 2.4.3	Species of Special Concern	
	-	Alien Invasive species	
		na	
	2.5.1	Permit Requirements	
3	IMPACT A	SSESSMENT	26
	3.1 Ass	essment of the significance of the potential impacts	
	3.1.1	Criteria of assigning significance to potential impacts	
	3.1.2	Significance Rating	
	3.2 Ider	ntification of potential impacts	27
	3.2.1	Possible impacts on biodiversity during construction and operations	
	3.2.2	Summary of actions, activities, or processes that have sufficiently significant impacts	s to require
	mitigatior 3.2.3	Potential cumulative impacts	27
4		DN AND MANAGEMENT	
4			
_	-	etation and Flora Clearing and Relocation Plan	
5		SIONSCES	
7		CES	
8		(B: ENVIRONMENTAL MANAGEMENT PLAN	
	8.1 Biod	liversity Requirements	36
		Infrastructural Requirements	37

	8.1.2	Final Rehabilitation	
	8.1.3	Monitoring and Reporting	
	8.1.4	Closure objectives and their extent of alignment to the pre-construction environment	40
APPE	NDIX C: F	LORA AND FAUNA SPECIES	41
9	APPEND	X D: SPECIALIST CV, SACNASP REGISTRATION AND DECLARATION	45
Lis	t of Fi	gures	
Figu	re 1: Lay	out of existing and proposed facility.	6
Figu	re 2: Ma	p indicating locality of the site	13
Figu	re 3: Nat	ional Vegetation Type and Conservation Status (Vegmap and NBA)	13
Figu	re 4: Crit	ical Biodiversity Areas (ECBCP and SAPAD 2019)	13
Figu	re 5: Rive	ers and Wetlands	13
Figu	re 6: Geo	ology	13
Figu	re 7: Lan	d Use (2015)	13
Figu	re 8: Aer	ial Map	13
Figu	re 9: Ma	pped Vegetation and Sensitivity	22
Lis	t of Ta	bles	
Table	e 1: Sum	mary of Systematic Planning Frameworks and Biodiversity Features	9
Table	e 2: Flora	Species of Special Concern known to occur in the vicinity of the site	23
Tabl	e 3: Sum	mary indicating significance of potential impacts (SB = Significance BEFORE Mitig o	ation; SA =
Sign	ificance	AFTER Mitigation)	28

Abbreviations

CARA Conservation of Agricultural Resources Act 43 of 1983

CBA Critical Biodiversity Area

DEDEAT Department of Economic Development, Environmental Affairs and Tourism

DEMC Desired Ecological Management Class
DWS Department of Water Affairs and Sanitation

DWAF Department of Water Affairs and Forestry (former department name)

EA Environmental Authorisation
ECO Environmental Control Officer
EIA Environmental Impact Assessment
EIR Environmental Impact Report
EMC Ecological Management Class
EMP Environmental Management Plan

EMPr Environmental Management Programme report

ER Environmental Representative

ESS Ecosystem Services

IAP's Interested and Affected Parties

IEM Integrated Environmental Management

LM Local Municipality
masl meters above sea level

NBA National Biodiversity Assessment

NEMA National Environmental Management Act 107 of 1998

NFA National Forests Act

NEMBA National Environmental Management: Biodiversity Act 10 of 2004

NFA National Forest Act 84 of 1998

PEMC Present Ecological Management Class

PES Present Ecological State

PNCO Provincial Nature and Environment Conservation Ordinance (No. 19 of 1974).

RDL Red Data List
RHS Right Hand Side
RoD Record of Decision

SANBI South African National Biodiversity Institute

SDF Spatial Development Framework
SoER State of the Environment Report
SSC Species of Special Concern
TOPS Threatened of Protected Species

ToR Terms of Reference

+ve Positive-ve Negative

Glossary

Corridors:

Have important functions as strips of a particular type of landscape differing from adjacent land on both sides. Habitat, ecosystems or undeveloped areas that physically connect habitat patches. Smaller, intervening patches of surviving habitat can also serve as "stepping stones" that link fragmented ecosystems by ensuring that certain ecological processes are maintained within and between groups of habitat fragments.

Degraded habitat/land:

Land that has been impacted upon by human activities (including introduction of invasive alien plants, light to moderate overgrazing, accelerated soil erosion, dumping of waste), but still retains a degree of its original structure and species composition (although some species loss would have occurred) and where ecological processes still occur (albeit in an altered way). Degraded land is capable of being restored to a near-natural state with appropriate ecological management.

Ecological Processes:

Ecological processes typically only function well where natural vegetation remains, and in particular where the remaining vegetation is well-connected with other nearby patches of natural vegetation. Loss and fragmentation of natural habitat severely threatens the integrity of ecological processes. Where basic processes are intact, ecosystems are likely to recover more easily from disturbances or inappropriate actions if the actions themselves are not permanent. Conversely, the more interference there has been with basic processes, the greater the severity (and longevity) of effects. Natural processes are complex and interdependent, and it is not possible to predict all the consequences of loss of biodiversity or ecosystem integrity. When a region's natural or historic level of diversity and integrity is maintained, higher levels of system productivity are supported in the long run and the overall effects of disturbances may be dampened.

Ecosystem status:

Ecosystem status of terrestrial ecosystems is based on the degree of habitat loss that has occurred in each ecosystem, relative to two thresholds: one for maintaining healthy ecosystem functioning, and one for conserving the majority of species associated with the ecosystem. As natural habitat is lost in an ecosystem, its functioning is increasingly compromised, leading eventually to the collapse of the ecosystem and to loss of species associated with that ecosystem.

Ecosystem:

All the organisms of a particular habitat, such as a lake or forest, together with the physical environment in which they live.

Endangered:

Endangered terrestrial ecosystems have lost significant amounts (more than **60** % **lost**) of their original natural habitat, so their functioning is compromised.

Endemic:

A plant or animal species, or a vegetation type, which is naturally restricted to a particular defined region. It is often confused with indigenous, which means 'native, occurring naturally in a defined area'.

Environment:

The external circumstances, conditions and objects that affect the existence and development of an individual, organism or group. These circumstances include biophysical, social, economic, historical and cultural aspects.

Exotic:

Non-indigenous; introduced from elsewhere, may also be a *weed* or alien *invasive* species. Exotic species may be invasive or non-invasive.

Fragmentation (habitat):

Causes land transformation, an important current process in landscapes as more and more

development occurs.

Habitat:

The home of a plant or animal species. Generally, those features of an area inhabited by

animal or plant which are essential to its survival.

Indigenous:

Native; occurring naturally in a defined area.

Indigenous vegetation

Refers to vegetation consisting of indigenous plant species occurring naturally in an area, regardless of the level of alien infestation and where the topsoil has not been lawfully disturbed during the preceding ten years.

Least threatened terrestrial ecosystems:

These ecosystems have lost only a small proportion (more than 80 % remains) of their original natural habitat, and are largely intact (although they may be degraded to varying degrees, for example by invasive alien species, overgrazing, or overharvesting from the wild).

Riparian: River corridors:

Pertaining to, situated on or associated with a river bank.

River corridors perform several ecological functions such as modulating stream flow, storing water, removing harmful materials from water, and providing habitat for aquatic and terrestrial plants and animals. These corridors also have vegetation and soil characteristics distinctly different from surrounding uplands and support higher levels of species diversity, species densities, and rates of biological productivity than most other landscape elements. Rivers provide for migration and exchange between inland and coastal biotas.

Transformation:

In ecology, transformation refers to adverse changes to biodiversity, typically habitats or ecosystems, through processes such as cultivation, forestry, drainage of wetlands, urban development or invasion by alien plants or animals. Transformation results in habitat fragmentation – the breaking up of a continuous habitat, ecosystem, or landuse type into smaller fragments.

Transformed Habitat/Land:

Land that has been significantly impacted upon as a result of human interferences/disturbances (such as cultivation, urban development, mining, landscaping, severe overgrazing), and where the original structure, species composition and functioning of ecological processes have been irreversibly altered. Transformed habitats are not capable of being restored to their original states.

Tributary/
Drainage line:
Untransformed

A small stream or river flowing into a larger one.

Untransformed habitat/land:

Land that has not been significantly impacted upon by man's activities. These are ecosystems that are in a near-pristine condition in terms of structure, species composition and functioning of ecological processes.

Vulnerable:

Vulnerable terrestrial ecosystems have lost some (more than 60 % remains) of their original natural habitat and their functioning will be compromised if they continue to lose natural habitat.

Weed:

An indigenous or non-indigenous plant that grows and reproduces aggressively, usually a ruderal pioneer of disturbed areas. Weeds may be unwanted because they are unsightly, or they limit the growth of other plants by blocking light or using up nutrients from the soil. They can also harbour and spread plant pathogens.

Wetlands:

A collective term used to describe lands that are sometimes or always covered by shallow water or have saturated soils, and where plants adapted for life in wet conditions usually grow.

1 Introduction & Background

Engineering Advice and Services were commissioned by Quantum Foods (Pty) Ltd to undertake an Ecological Assessment for Eggland Farm egg laying facilities on Bergsig North Farm (Portion 4 of 431) and Diepkloof Farm (Portion 1 of 429). The purpose of this report is to assess the suitability of the site for the proposed development in terms of its ecological status, as well the requirements in terms of the relevant Environmental Legislation. The farm is situated along the R331 road between Thornhill and Loerie (Figure 2).

1.1 Background

1.1.1 <u>Basic Assessment for Future Expansion – Additional Chicken Houses</u>

Quantum Foods (Pty) Ltd wishes to expand the existing egg laying facility by adding two (2) more lay houses to the existing eight (8). The proposed lay houses will each house 40 000 hens, bringing the total capacity of the facility to 360 000 hens.

The existing packhouse facility processes 17 500 dozen eggs per day. The two additional lay houses will increase the daily throughput of the pack house to 22 500 dozen eggs per day. The facility can accommodate this increase in throughput without further expansion.

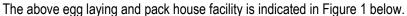




Figure 1: Layout of existing and proposed facility.

The farm has historically been developed as follows:

- 1. Development of four chicken houses in Phase 1 (Green Block) occurred in 1994/1995 before any regulations required the activity to obtain environmental authorisation (~1.75 Ha).
- 2. Development of two more chicken houses (~1 Ha) was then constructed in 1996 and a pack house (~1 Ha) in 1997/1998 as Phase 2 (Turquoise Block). This is was undertaken before regulations required the activity to obtain environmental authorisation.
- 3. Development of two more chicken houses in Phase 3 (Pink Block) was completed in 2005 (~1.1 Ha). No environmental authorisation was undertaken before construction of this phase and hence the activity is deemed to be an illegal activity. This phase of development requires a Section 24G application, for which a separate Ecological Assessment Report has been compiled. The listing notices which were triggered by the development of this phase are listed below based on the 2006 NEMA regulations:

<u>Listing Notice 1, Activity 1:</u> The construction of facilities or infrastructure, including associated structures or infrastructure, for – (h) the concentration of animals for the purpose of commercial production in densities that exceed - (v) three square metres per head of poultry and more than 250 poultry per facility at any time, excluding chicks younger than 20 days;

Based on on-site investigations and a detailed desktop study including analysis of available historical aerial imagery the entire site (including phase 1 and 2), it is concluded that, at the time of construction, the affected area was most likely vegetated with pastures. The specific age and state of these unknown pastures cannot be confirmed due to lack of aerial imagery, but a conservative assumption would be that they were likely to be very similar to today. This is addressed in this report.

4. Phase 4 (Red Block) which entails the proposed construction of two additional chicken houses to be developed (~0.84 Ha). The listed triggers are mentioned above in Section 1.3 for which this Basic Assessment Ecological Assessment report has been compiled.

1.2 Methodology and Approach

The proposed methodology and approach are outlined below:

- Conduct a comprehensive desktop study and identify potential risks relating to vegetation, flora and fauna of the site and surrounding area. This will include the relevant Regional Planning frameworks,
- Conduct a detailed site visit to assess the following:
 - Detailed field survey of vegetation, flora and habitats and record any fauna present:
 - Compile comprehensive species list, highlighting species that are of special concern, threatened, Red Data species and species requiring permits for destruction/relocation in terms of NEMBA and the Provincial Nature Conservation Ordinance No. 19 of 1974, etc.
 - Detailed mapping of the various habitat units and assessment of habitat integrity, ecological sensitivity, levels of degradation and transformation, alien invasion and Species of Conservation Concern, the outcome being a detailed sensitivity map ranked into high, medium or low classes.
- Reporting will be comprised of a preliminary summary, with identification of anticipated impacts and risks, a draft detailed Assessment Report (for public review and comment) and should any comments be raised these will be addressed in a Final Assessment Report. This report is for the Draft BAR which will go for public consultation following which a Final BAR will be issued. The draft and final detailed reports will address the following:
 - Indicate any assumptions made and gaps in available information. Assessment of all the vegetation types and habitat units within the relevant Regional Planning Frameworks;
 - A detailed species list highlighting the various Species of Conservation Concern categories (endemic, threatened, Red Data species and other protected species requiring permits for destruction/relocation and invasive/exotic weeds);
 - Description and assessment of the habitat units and site sensitivities ranked into high, medium or low classes based on sensitivity and conservation importance. A standard methodology has been developed based on other projects in the specific area;
 - A habitat sensitivity map will be compiled, indicting the sensitivities as described above;
 - A map indicating buffers (if required) in order to accommodate Regional Planning requirements;

- Assessment of Impacts and Mitigation Measure, as well as specific measure that may be required for alternative development plans;
- A comprehensive EMPr for inclusion in the reports and EMP with specific management actions for construction and Operation.

1.3 Legislation Framework

In terms of NEMA EIA Regulations (07 April 2017), the following Listing notices have bearing on this report:

LN1	Basic Assessment				
5.	The development and related operation of facilities or infrastructure for the concentration of— (i) more than 1 000 poultry per facility situated within an urban area, excluding chicks younger than 20 days; (ii) more than 5 000 poultry per facility situated outside an urban area, excluding chicks younger than 20 days; (iii) more than 5000 chicks younger than 20 days per facility situated within an urban area; or (iv) more than 25000 chicks younger than 20 days per facility situated outside an urban area.	The proposed activity will result in the development and operation of an egg laying facility.			
27.	The clearance of an area of 1 hectares or more, but less than 20 hectares of indigenous vegetation, except where such clearance of indigenous vegetation is required for— (i) the undertaking of a linear activity; or (ii) maintenance purposes undertaken in accordance with a maintenance management plan.	Although there is 'indigenous vegetation' on site, it is confirmed to be secondary in nature. Vegetation now present is a result of colonisation by common grasses, most likely having origins in historical use as pastures, as well as some natural/secondary colonisation of common sandstone grassyfynbos species as well as non-indigenous and weed species from surrounding areas.			
LN 2	Full Scoping and EIA				
N/A N/A		No affected triggers			
N/A	N/A	No affected triggers			

Other relevant legislation includes the following:

<u>EIA Regulations (08 December 2014; GN R. 982 as amended (07 April 2017):</u> Published in terms of NEMA trigger the need for applicants to undertake either a Basic Assessment or Scoping and Environmental Impact Assessment if the proposed activity is included in one or more of the three Listing Notices; and Listing Notice 3 (listing activities and sensitive areas per province, for which a Basic Assessment process must be conducted).

<u>Water Use Authorisations: National Water Act (No. 36 of 1998):</u> Requires that provision is made both in terms of water quantity and quality for 'the reserve', namely to meet the ecological requirements of freshwater systems and basic human needs of downstream communities. It is essential in preparing an EMP that any impacts on water resources be they surface water or groundwater resources, and/ or impacts on water quality or flow, are carefully assessed and evaluated against both the reserve requirement and information on biodiversity priorities. This information will be required in applications for water use licenses or permits and/or in relation to waste disposal authorisations.

<u>NEMA:</u> Environmental management principles set out in NEMA, and other Specific Environmental Management Acts (SEMAs) should guide decision making throughout the project life cycle to reflect the objective of sustainable

development. One of the most important and relevant principles is that disturbance of ecosystems, loss of biodiversity, pollution and degradation of environment and sites that constitute the nation's cultural heritage should be avoided, minimised or as a last option remedied. This is supported by the <u>Biodiversity Act</u> as it relates to loss of biodiversity.

<u>Liability</u> for any environmental damage, pollution, or ecological degradation: Arising from any and all -related activities occurring inside or outside the area to which the permission/right/permit relates is the responsibility of the rights holder. The National Water Act and NEMA both oblige any person to take all reasonable measures to prevent pollution or degradation from occurring, continuing or reoccurring (polluter pays principle). Where a person/company fails to take such measures, a relevant authority may direct specific measures to be taken and, failing that, may carry out such measures and recover costs from the person responsible.

<u>Public participation:</u> Public consultation and participation processes prior to granting licences or authorisations can be an effective way of ensuring that the range of ways in which the activities impact on the environment, social and economic conditions are addressed, and considered when the administrative discretion to grant or refuse the licence is made.

<u>Constitution of Republic of South Africa (1996):</u> Section 24(a) of the Constitution states that everyone has the right 'to an environment that is not harmful to their health or well-being'. Construction activities must comply with South African constitutional law by conducting their activities with due diligence and care for the rights of others.

<u>National Forests Act 84 of 1998 with Amendments:</u> Lists Protected trees, requiring permits for removal Department of Agriculture, Forestry and Fisheries).

Conservation of Agricultural Resources Act 43 of 1993: Lists Alien invasive species requiring removal.

<u>Eastern Cape Nature and Environmental Conservation Ordinance 19 of 1974:</u> Lists Protected species, requiring permits for removal (Department of Economic Development, Environmental Affairs and Tourism).

1.4 Systematic Planning Frameworks and Biodiversity Features

Table 1 below contains a summary of the following applicable regional Systematic Planning Framework features:

- Vegetation Types and Conservation Status
- Critically Endangered and Endangered Ecosystems (NBA)
- Vulnerable Ecosystems (NBA)
- Critical Biodiversity Areas (ECBCP)
- Ecological Support Areas (None)
- Protected Areas and Protected Area buffers (SAPAD)
- River and Wetland Freshwater Ecosystem Priority Areas (FEPAs)
 - Within 500/100/32 m of Perennial and Non-perennial Rivers and Natural/Artificial Wetlands

Table 1. Cumanaan.	of Constangation Diameters	Fuenes and also and	Biodiversity Features.
Table C Summary (n Systematic Plannino	Frameworks and	BIOOMERSIN FEATURES

Feature	Description	Implications/Comment			
Affected Vegetation Types	Kouga Grassy	Logot Concern (National Biodiversity Assessment 2019)			
(National - VegMap)	Sandstone Fynbos	Least Concern (National Biodiversity Assessment 2018			
Critically Endangered and					
Endangered Ecosystems	N/A	None			
(National) NEMBA, NBA 2018					
Vulnerable Ecosystems	None	N/A			
(National)	INOTIE	I W/A			

Feature	Description	Implications/Comment				
Affected Vegetation Types (Regional)	N/A	None				
Critical Biodiversity Areas (Regional: ECBCP)	None	The recommendations for CBA's are as follows: Functional landscapes: Manage for sustainable development, keeping natural habitat intact in wetlands (including wetland buffers) and riparian zones. Environmental authorisations should support ecosystem integrity. Transformed landscapes: Manage for sustainable development.				
Forests	None	N/A				
Aquatic Critical Biodiversity Areas	None	N/A				
International Bird Areas None		N/A				
Protected Areas within 5 km	Loerie Nature Reserve	Site is within 5 km of The Loerie Nature Reserve				
National Parks within 10 km	None	N/A				
Within 500 m of Rivers and Wetlands	Non-Perennial River	A non-perennial drainage line is located to the west and a man-made dam to the east of the site. Development of the site will have no direct impact on this watercourse or dam.				
Within 100 m of River or Wetland None		N/A				
Within 32 m of a watercourse/wetland	None	N/A				
Surrounding Land Uses	Agriculture	Area is predominantly surrounded by agricultural land (historical pastures with secondary vegetation)				

1.4.1 <u>Vegetation of Southern Africa (VEGMAP)</u>

As indicated in

Figure 3 the primary vegetation unit affected by the proposed development (Mucina & Rutherford, 2006) *is Kouga Grassy Sandstone Fynbos* (Least Threatened – NBA 2018). The site and surroundings may also contain elements of *Loerie Conglomerate Fynbos* (Least Threatened – NBA 2018).

Kouga Grassy Sandstone Fynbos

Distribution Western and Eastern Cape Provinces: Between Uniondale and Uitenhage, generally surrounding FFs 27 Kouga Sandstone Fynbos at lower altitudes and often on northerly aspects. Along the lower flanks of the Kouga Mountains in the Langkloof north of Joubertina and the northern and lower slopes of the Suuranysberge to the low mountains and flats north of Humansdorp. Along the lower slopes of the Kouga and Baviaanspoort Mountains in Baviaanspoort as well as the northern slopes of the Baviaanspoort Mountains and the northern and lower slopes of the Groot Winterhoekberge, Elandsberge and Van Stadensberg including the valleys of the upper reaches of the Elands and Kwa-Zunga Rivers. Also on various ridges embedded in FRs 16 Uniondale Shale Renosterveld south to east of Willowmore including Antoniesberg and Witberg. Altitude 220–1 220 m, mainly 300–900 m (concentrated around 480–560 m).

Vegetation & Landscape Features Low shrubland with sparse, emergent tall shrubs and dominated by grasses in the undergrowth, or grassland with scattered ericoid shrubs. The lower dry slopes, where leaching is less severe and nutrient levels are higher, support a higher grassy cover.

Geology & Soils Acidic lithosol soils derived from sandstones of the Table Mountain Group as well as quartzitic sandstones of the Witteberg Group (Nardouw Subgroup). Glenrosa and Mispah forms prominent. Land types mainly lb and Fa.

Climate MAP 270–800 mm (mean: 540 mm), evenly throughout the year with a slight peak in March and October–November. Mean daily maximum and minimum temperatures 27.0°C and 4.2°C for February and July, respectively. Frost incidence 2–10 days per year.

Important Taxa Small Tree: Protea nitida. Succulent Tree: Aloe ferox. Tall Shrubs: Aspalathus kougaensis, A. nivea, Dodonaea viscosa var. angustifolia. Low Shrubs: Agathosma mucronulata, A. pilifera, A. puberula, A. spinosa, Aspalathus fourcadei, Cliffortia drepanoides, Clutia alaternoides, C. polifolia, Diosma prama, D. rourkei, Disparago ericoides, Erica demissa, E. pectinifolia, E. sparsa, E. thamnoides, Euryops euryopoides, Helichrysum teretifolium, Leucadendron salignum, Leucospermum cuneiforme, Otholobium carneum, Passerina obtusifolia, P. pendula, Phylica axillaris, P. lachneaeoides, Polygala myrtifolia, Protea foliosa, Pteronia incana, Stoebe plumosa, Tephrosia capensis. Herbs: Alepidea capensis, Centella virgata, Gazania krebsiana subsp. krebsiana, Helichrysum felinum, Knowltonia capensis. Geophytic Herbs: Bobartia orientalis subsp. orientalis, Geissorhiza roseoalba, Watsonia meriana. Graminoids: Anthochortus crinalis, Brachiaria serrata, Cannomois scirpoides, C. virgata, Cymbopogon marginatus, Digitaria eriantha, Diheteropogon filifolius, Eragrostis curvula, Heteropogon contortus, Hypodiscus albo-aristatus, H. striatus, H. synchroolepis, Ischyrolepis capensis, I. gaudichaudiana, Mastersiella purpurea, Melinis repens subsp. repens, Merxmuellera papposa, M. stricta, Pentameris distichophylla, Pentaschistis eriostoma, P. pallida, Restio triticeus, Rhodocoma fruticosa, Tetraria capillacea, T. cuspidata, T. fourcadei, T. involucrata, Thamnochortus fruticosus, Themeda triandra, Trachypogon spicatus, Tristachya leucothrix.

Endemic Taxa Tall Shrub: Freylinia crispa. Low Shrubs: Argyrolobium parviflorum, A. trifoliatum, Cullumia cirsioides, Eriocephalus tenuipes, Euchaetis vallis-simiae, Sutera cinerea. Succulent Shrub: Lampranthus lavisii. Herbs: Annesorhiza thunbergii, Aster laevigatus, Centella didymocarpa, Peucedanum dregeanum. Geophytic Herbs: Cyrtanthus flammosus, C. labiatus, C. montanus, Gladiolus uitenhagensis. Succulent Herb: Gasteria glauca. Graminoid: Restio vallis-simius.

Conservation Least threatened. Target 23%. About 20% conserved in wilderness and conservation areas including the Baviaanskloof, Berg Plaatz, Groendal, Guerna, Kouga, Welbedacht State Forest, and in Mierhoopplaat and Stinkhoutsberg Nature Reserves. About 2% in addition enjoy protection in private reserves such as Jumanji Game Farm, Rooi Banke Forest Reserve, Paardekop Game Farm, Thaba Manzi Game Farm, and in Beakosneck, Kouga and Sepree River Private Nature Reserves. Some 9% transformed (cultivation) but in addition much transformed to grassy pasture by too frequent burning. Notable aliens include *Pinus pinaster*, *Acacia cyclops* and *A. mearnsii*. Erosion very low and low, but also high in some areas.

FFt 2 Loerie Conglomerate Fynbos

Distribution Eastern Cape Province: Hankey Valley on both sides of the Gamtoos River, from Andrieskraal to Mondplaas on the southwestern side, and Patensie to Thornhill on the northeastern side. Also found in the lower Kwazunga Valley above Springfield and Rooikrans near Uitenhage. Altitude 80–400 m.

Vegetation & Landscape Features Moderately undulating plains dissected by major rivers. Vegetation low shrubland or grassland with sparse emergent tall shrubs, and rich in succulents and geophytes. Structurally these are graminoid, asteraceous and proteoid fynbos types.

Geology & Soils Acidic, moist clay-loam, Glenrosa and Mispah soils and conglomerates associated with shales and conglomerates of the Karoo Uitenhage sequence. Land types mainly Fc, Fa and Ib.

Climate MAP 360–780 mm (mean: 600 mm), even throughout the year with a slight bimodal peak in March and October–November. Mean daily maximum and minimum temperatures 26.1°C and 6.9°C for February and July, respectively. Frost incidence about 3 days per year.

Important Taxa (TCape thickets) Tall Shrubs: Aspalathus nivea, Azima tetracantha, Cliffortia linearifolia, Diospyros pallens, Dodonaea viscosa var. angustifolia, Euclea undulata, Grewia occidentalis, Gymnosporia capitata, Protea neriifolia, P. repens, Schotia afra var. afraT. Low Shrubs: Anthospermum galioides subsp. galioides, Asparagus subulatus, Barleria pungens, Cliffortia ruscifolia, Clutia polifolia, Elytropappus rhinocerotis, Erica demissa, E. pectinifolia, Felicia muricata subsp. cinerascens, Galenia secunda, Helichrysum anomalum, H. odoratissimum, H. zeyheri, Indigofera denudata, Leucadendron salignum, Leucospermum cuneiforme, Otholobium pictum, Passerina obtusifolia, Pelargonium odoratissimum, Protea foliosa, Senecio linifolius, Succulent Shrubs: Cotyledon orbiculata var. oblonga, Crassula cultrata, C. tetragona, Euphorbia polygona. Woody Climbers: Capparis sepiaria var. citrifolia, Rhoicissus digitata. Woody Succulent Climber: Zygophyllum foetidum. Small Tree: Protea nitida. Herbs: Commelina africana, Hibiscus pusillus, Salvia triangularis. Geophytic Herbs: Babiana patersoniae, Drimia intricata, Geissorhiza bracteata, Gladiolus longicollis, Polyxena ensifolia, Sansevieria hyacinthoides, Spiloxene trifurcillata. Succulent Herbs: Crassula nemorosa, Haworthia cooperi. Herbaceous Climber: Cyphia sylvatica. Herbaceous Succulent Climbers: Ceropegia cancellata, Pelargonium peltatum. Graminoids: Aristida junciformis subsp. galpinii, Brachiaria serrata, Cymbopogon marginatus, Cynodon dactylon, Eragrostis obtusa, Eustachys paspaloides, Ficinia tristachya, Ischyrolepis gaudichaudiana, I. sieberi, Pentaschistis angustifolia, P. colorata, Restio triticeus, Sporobolus africanus, Stipa dregeana, Tetraria cuspidata, Themeda triandra, Trachypogon spicatus.

Endemic Taxon Succulent Shrub: Erepsia aristata.

Conservation Least threatened. Target 23%. Some 11% statutorily conserved in the Groendal Wilderness Area. Small patches are also found in the private Kabeljous River Natural Heritage Site. About 9% transformed (cultivation). Erosion very variable, including significant areas of high and moderate erosion, but also very low in some areas.

Remarks Fire-protected gullies with AT 4 Gamtoos Thicket and a forest (dominated by *Ficus sur*) form an intricate mosaic with the fynbos. The boundary towards adjacent renosterveld is particularly indistinct and very broad, supporting communities of transitional character. The flatter, old African surfaces are dominated by *Cliffortia ruscifolia* and *Dodonaea viscosa var. angustifolia*.

1.4.2 National Biodiversity Assessment (NBA)

Status indicated in

Figure 3

Critically Endangered and Endangered Ecosystems (National) - None

Vulnerable Ecosystems (National) - None

IMPLICATIONS: None

1.4.3 <u>Eastern Cape Biodiversity Conservation Plan (ECBCP)</u>

Critical biodiversity areas (CBAs) are terrestrial and aquatic features in the landscape that are critical for conserving biodiversity and maintaining ecosystem functioning (SANBI 2007). These form the key output of the conservation plan. They are used to guide protected area selection and should remain in their natural state as far as possible.

As indicated in

Figure 4, the Eastern Cape Biodiversity Conservation Plan (ECBCP, 2007) the site is not situated within area designated as CBA status (terrestrial).

IMPLICATIONS: None

1.4.4 <u>Sub-Tropical Ecosystem Planning (STEP)</u>

No Sub-Tropical Ecosystem Planning (STEP) vegetation units are affected.

IMPLICATIONS: None

1.4.5 Garden Route Biodiversity Sector Plan (GRBSP)

Site does not fall within the Garden Route Biodiversity Sector Plan

IMPLICATIONS: None

1.4.6 Rivers and Wetlands

No perennial or non-perennial rivers and/or natural or artificial wetlands/dams (Figure 5) will be affected by the proposed development.

IMPLICATIONS: None

1.5 Implications of Systematic Planning frameworks

The development of the site is unlikely to compromise any vegetation units or critical ecological processes at a national regional or local level significantly due to the following:

- the condition and sensitivity of the site, which is highly altered from its natural state and lacks any intact/semi intact vegetation.
- the site being located outside of any designated Critical Biodiversity Areas, which are priority conservation areas to meet conservation targets;
- the implementation of a sound Environmental Management Plan during construction and operation.
- the implementation of a formalized rehabilitation and landscaping plan, utilising indigenous species and a waterwise approach.

Loss of vegetation cover (habitat) and species (flora and fauna) will be localised to the development footprint and have a minimal and negligible impact (including cumulative impact) at a local, regional and national level as the site is largely devoid of conservation worthy vegetation due to historical land use.

The impact of the proposed development of the site for development, within an area already disturbed from historical agricultural use is unlikely to have any significant negative ecological process impacts at a national, regional and local level. The site is furthermore not situated directly within any critical ecological corridors nor will the proposed development result in any ecological corridor fragmentation. The implementation of best practice guidelines and implementation of the recommendations of the EMPr will be effective management to minimise any negative consequences.

1.6 Systematic Planning Maps

Figure 2: Map indicating locality of the site

Figure 3: National Vegetation Type and Conservation Status (Vegmap and NBA)

Figure 4: Critical Biodiversity Areas (ECBCP and SAPAD 2019)

Figure 5: Rivers and Wetlands

Figure 6: Geology

Figure 7: Land Use (2015)

Figure 8: Aerial Map

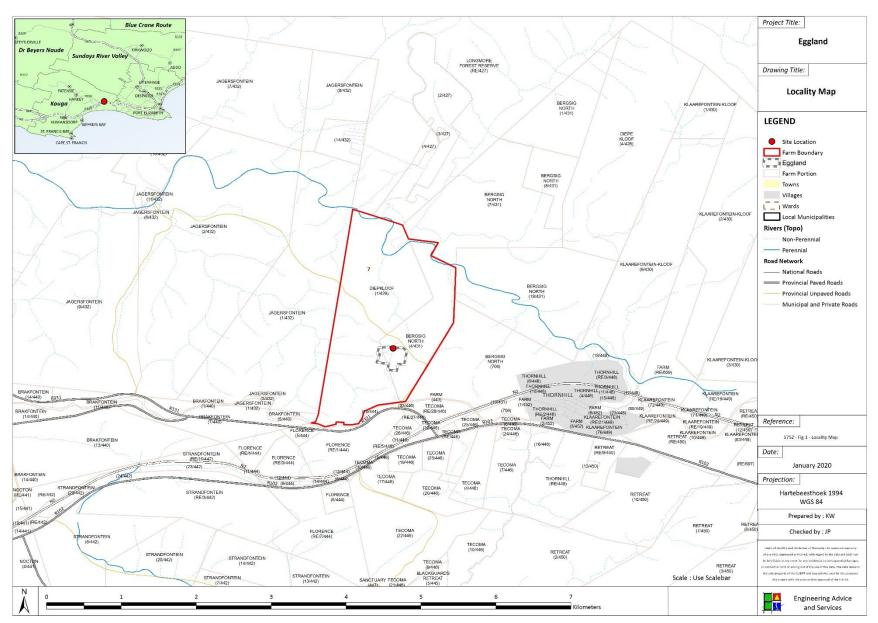


Figure 2: Map indicating locality of the site

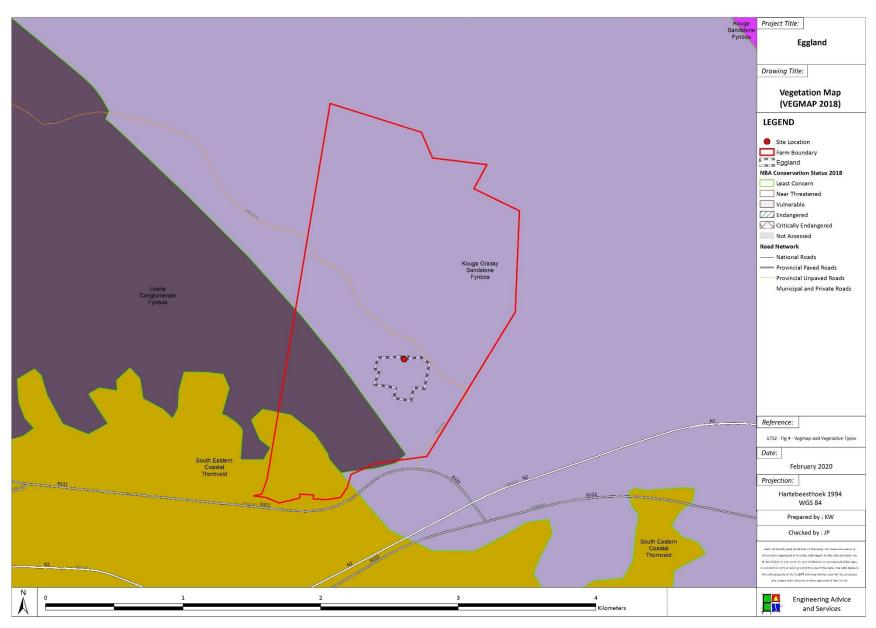


Figure 3: National Vegetation Type and Conservation Status.

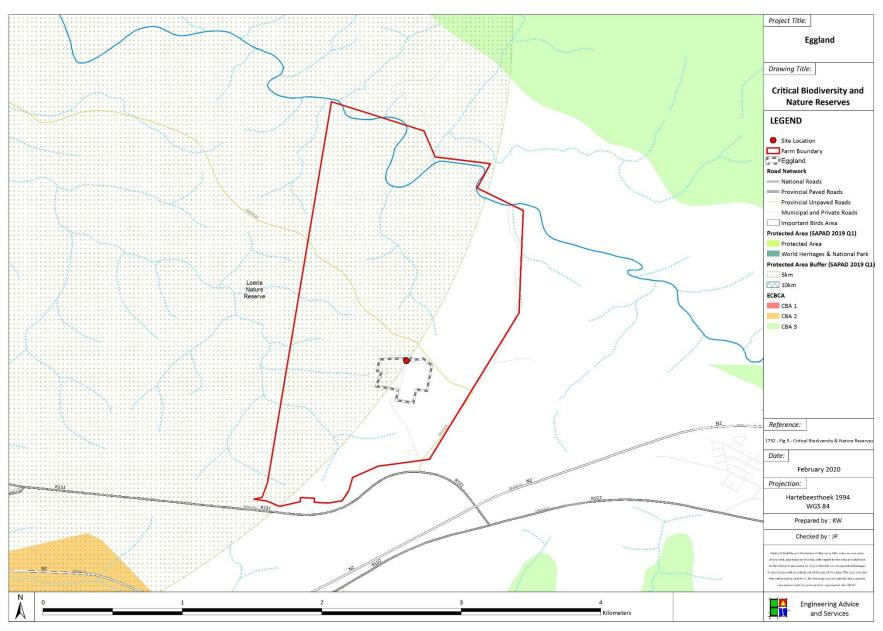


Figure 4: Critical Biodiversity Areas (ECBCP and SAPAD 2019)

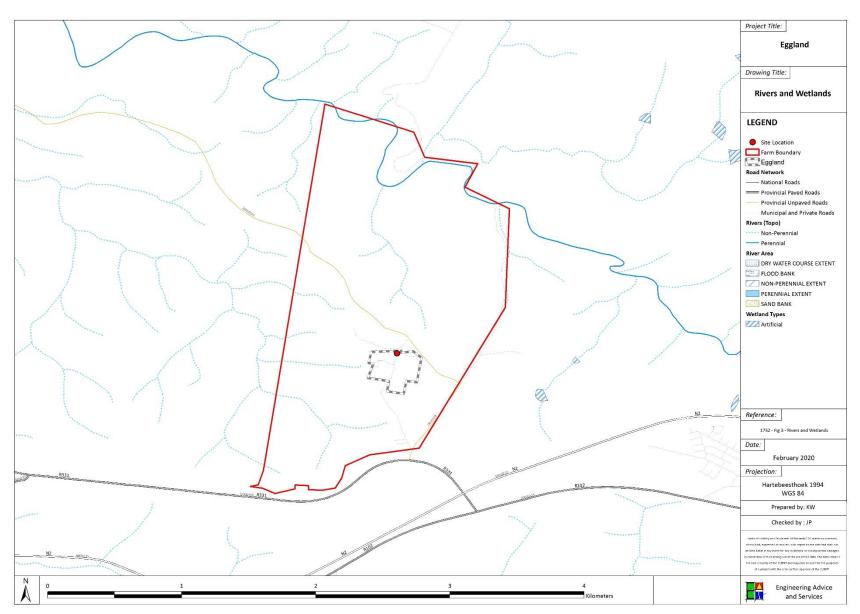


Figure 5: Rivers and Wetlands

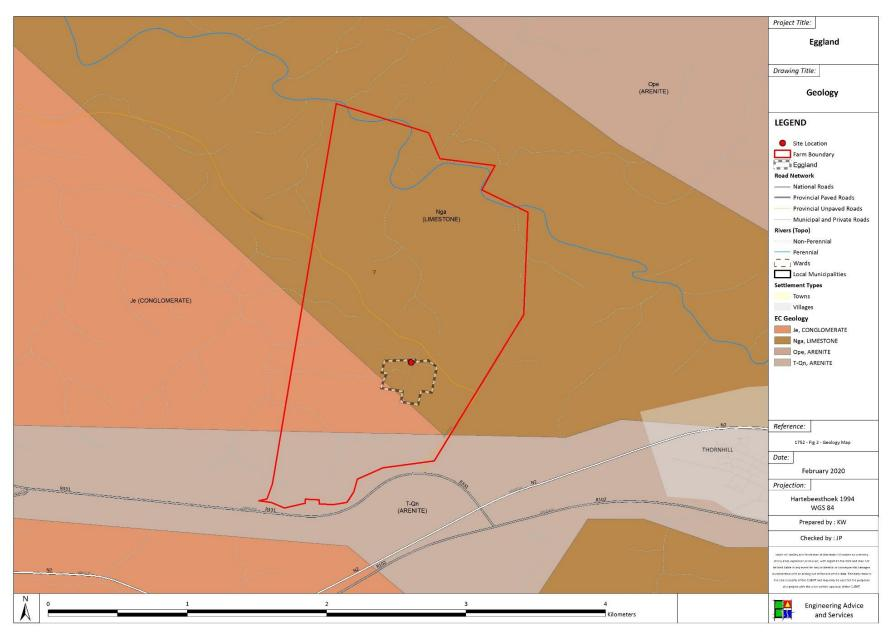


Figure 6: Geology

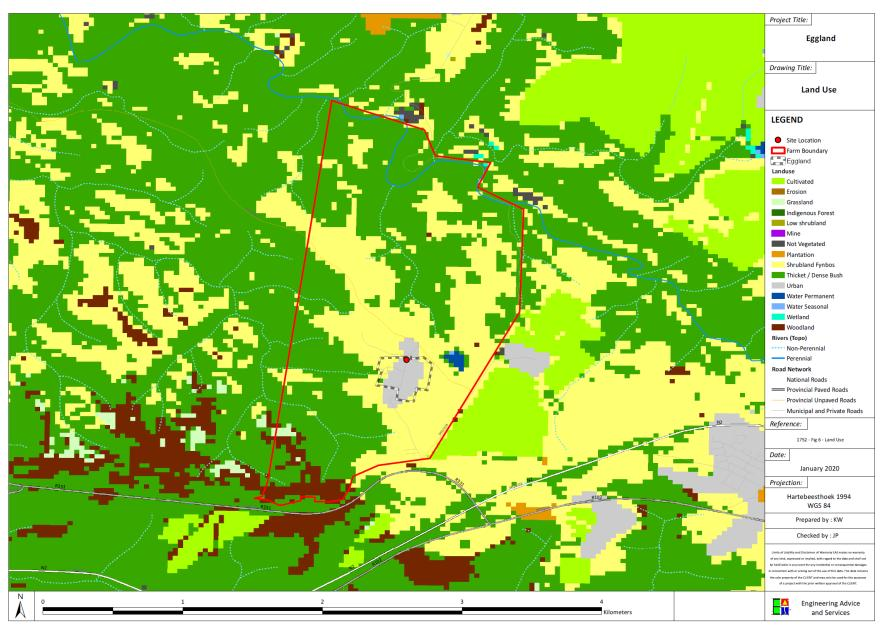


Figure 7: Land Use (2015)

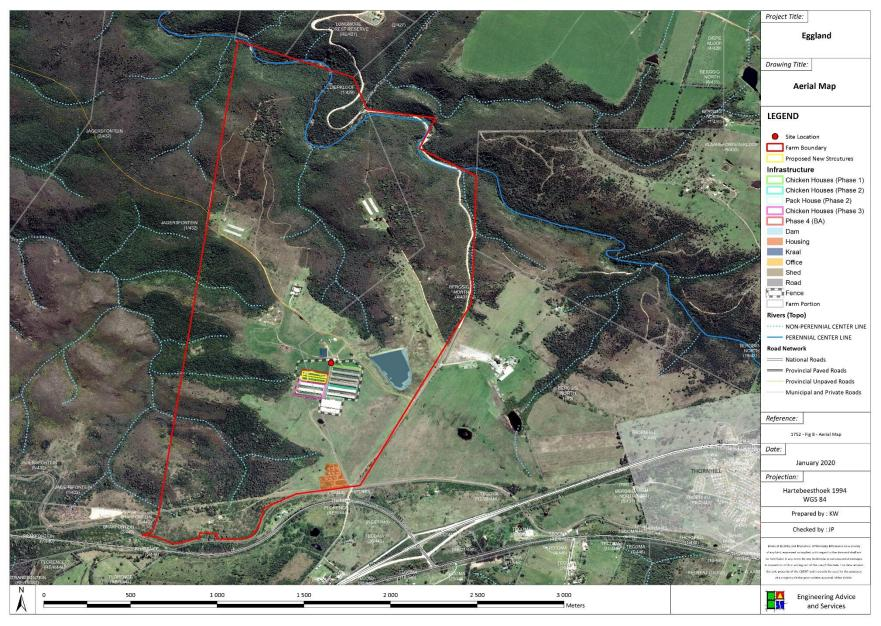


Figure 8: Aerial Map

2 Description of the Terrestrial Environment

2.1 Site Locality

The subject site (Quantum Foods Eggland) is situated on Farm Bergsig North (4/431) and Farm Diepkloof (1/429) along the DR01928, just outside of Thornhill, Eastern Cape. The Egg lying area is fenced off and currently has 8 laying buildings with the intention of constructing two new buildings. The portion of the farm fenced off is approximately 6.61 ha and it is proposed that an additional \pm 0.4 ha of this will be developed to accommodate two additional laying houses. The proposed expansion area is currently vacant and vegetated with predominantly grasses and is mowed regularly.

2.2 Summary of Terrestrial Environment

The table below provides a description of the on-site natural biophysical features:

Feature	Implication
Topography and drainage	
The site is generally flat, sloping slightly to the west. The area drains into the non-perennial river to the west.	The site is generally suited to the proposed development.
Vegetation	
Secondary vegetation, which is predominantly grasses with some shrubs and small ruderal weeds which is regularly mowed.	Suitable for proposed activity.
Indigenous Flora	
No Species of Special Concern noted to be present	Permits for removal of protected flora and fauna are unlikely to be required
Forest	
None	N/A
Indigenous and protected trees	
None	N/A
Fauna	
The grassy vegetation on the site may provide transient habitat for a wide range of commonly occurring small mammals, birds, reptiles and amphibians but is unlikely due to the transformed nature.	None of concern likely to be affected significantly. Any fauna on the site will most likely migrate to surrounding areas during construction.
Alien Invasive Species	
None	N/A
Drainage Lines and Rivers	
Non-perennial river situated approximately 100 m to the west of the site.	Drainage line will not be directly impacted by proposed activity.
Wetlands	
Man-made dam is located to the east of the site, no natural wetlands present. This may act as habitat for various water fowl.	Artificial wetland (dam) will not be directly impacted by proposed activity.

2.3 Ecological Processes

With reference to the above summary:

- 1. The site is surrounded by open pastures and the existing egg lying buildings as well as a packing station.
- 2. The site has been historically used as agricultural pastures and is therefore degraded in nature. It was historically Kouga Grassy Sandstone Fynbos, with rich elements of fynbos species.
- 3. The site is **not** located near any significant rivers or wetlands.
- 4. The site is **not** located within areas identified as Critical Biodiversity Area.
- 5. The vegetation on site is a mosaic of common grasses, shrubs, ruderal weeds.

2.4 On-site Vegetation, Flora and Mapped Sensitivity

2.4.1 Proposed new chicken houses

A site visit was conducted during January 2020. Site investigations confirmed that the site of the proposed new chicken houses is located in a heavily disturbed fenced off area that is dominated by grasses and some small ruderal weeds. The site appears to be mowed regularly and can thus be deemed to be transformed.

The proposed site for the two new chicken houses is highly transformed and lacks any of the species typical of the vegetation unit (Sandstone Grassy Fynbos and/or Thicket/Thornveld) which is likely to have historically occurred in this area, namely *Kouga Grassy Sandstone Fynbos* and/or *Thornhill Thornveld*. The area proposed for development is completely fenced off from the surrounding landscape including any ecological corridors or intact vegetation. The site is comprised up of grasses with some ruderal weeds. No trees are present. The immediate surrounding area has historically been used as pastures for livestock and are primarily vegetated with grasses and some secondary grassy fynbos (herbaceous) and occasional thicket/thornveld (tree and shrub) elements common to the surrounding vegetation units.

The site for the development of the two new chicken houses can be described as having a low to very low Ecological sensitivity (Figure 9).



Figure 9: Mapped Vegetation and Sensitivity.

2.4.2 Species of Special Concern

Based on a desktop Assessment of existing online databases as well as field verification, the potential list of flora species that may occur near or within the site, is limited. No intact or semi-intact patches of fynbos were noted to be present within the site.

Red Data Book, Rare, Endangered, Protected Species

 Within Kouga Grassy Sandstone Fynbos, there are some protected species which characteristically exist in the vegetation unit, however after a site investigation, no PNCO species were noted to be present within the affected area.

- No plant species listed as Critically Endangered, Endangered or Near Threatened in the National Red List for South African Plants were recorded at the study site.
- No flora species listed under Threatened and Protected Species (T.o.P.S.) were noted to be present during the site assessment.

Table 2 provides a detailed list of species protected in term of the P.N.C.O. and NFA, for which permits will be required should they occur and require removal. No protected trees were noted within the site. Due to limited sampling time, presence or absence of all species cannot be confirmed without detailed seasonal site visits, but the risk of any Critically Endangered or Endangered species being present is Very Low.

Table 2: Flora Species of Special Concern known to occur in the vicinity of the site

Agathosma mucronulata Agathosma pilifera Agathosma puberula	RUTACEAE RUTACEAE	PNCO	No	Laur Chrisha
	RUTACEAE		110	Low Shrubs
Agathosma puberula		PNCO	No	Low Shrubs
J	RUTACEAE	PNCO	No	Low Shrubs
Agathosma spinosa	RUTACEAE	PNCO	No	Low Shrubs
Aloe ferox	ASPHODELACEAE	PNCO	No	Succulent Tree
Anthochortus crinalis	RESTIONACEAE	PNCO	No	Graminoids
Bobartia orientalis subsp. orientalis	IRIDACEAE	PNCO	No	Geophytic Herbs
Cannomois scirpoides	RESTIONACEAE	PNCO	No	Graminoids
Cannomois virgata	RESTIONACEAE	PNCO	No	Graminoids
Clutia alaternoides	EUPHORBIACEAE	PNCO	No	Low Shrubs
Clutia polifolia	EUPHORBIACEAE	PNCO	No	Low Shrubs
Cyrtanthus flammosus	AMARYLLIDACEAE	End, PNCO	No	Geophytic Herbs
Cyrtanthus labiatus	AMARYLLIDACEAE	End, PNCO	No	Geophytic Herbs
Cyrtanthus montanus	AMARYLLIDACEAE	End, PNCO	No	Geophytic Herbs
Diosma prama	RUTACEAE	PNCO	No	Low Shrubs
Diosma rourkei	RUTACEAE	PNCO	No	Low Shrubs
Erica demissa	ERICACEAE	PNCO	No	Low Shrubs
Erica pectinifolia	ERICACEAE	PNCO	No	Low Shrubs
Erica sparsa	ERICACEAE	PNCO	No	Low Shrubs
Erica thamnoides	ERICACEAE	PNCO	No	Low Shrubs
Euchaetis vallis-simiae	RUTACEAE	End, PNCO	No	Low Shrubs
Gasteria glauca	ASPHODELACEAE	End, PNCO	No	Succulent Herb
Geissorhiza roseoalba	IRIDACEAE	PNCO	No	Geophytic Herbs
Gladiolus uitenhagensis	IRIDACEAE	End, PNCO	No	Geophytic Herbs
Hypodiscus albo-aristatus	RESTIONACEAE	PNCO	No	Graminoids
Hypodiscus striatus	RESTIONACEAE	PNCO	No	Graminoids
Hypodiscus synchroolepis	RESTIONACEAE	PNCO	No	Graminoids
Ischyrolepis capensis	RESTIONACEAE	PNCO	No	Graminoids
Ischyrolepis gaudichaudiana	RESTIONACEAE	PNCO	No	Graminoids
Leucadendron salignum	PROTEACEAE	PNCO	No	Low Shrubs
Leucospermum cuneiforme	PROTEACEAE	PNCO	No	Low Shrubs
Mastersiella purpurea	RESTIONACEAE	PNCO	No	Graminoids
Protea foliosa	PROTEACEAE	PNCO	No	Low Shrubs
Protea nitida	PROTEACEAE	PNCO	No	Small Tree
Restio triticeus	RESTIONACEAE	PNCO	No	Graminoids
Restio vallis-simius	RESTIONACEAE	End, PNCO	No	Graminoid
Rhodocoma fruticosa	RESTIONACEAE	PNCO	No	Graminoids
Thamnochortus fruticosus	RESTIONACEAE	PNCO	No	Graminoids
Watsonia meriana	IRIDACEAE	PNCO	No	Geophytic Herbs

^{**}PNCO – Provincial Nature Conservation Ordinance (19 of 1974); NFA – National Forests Act, End - Endemic

Permits from the relevant authority (Department of Economic Development, Environmental Affairs and Tourism) are required for the removal, translocation or destruction of all plants listed as protected; and all faunal species, in terms of the Provincial Nature and Conservation Ordinance (No. 19 of 1974). It is not anticipated that s comprehensive flora search and rescue will be required at this stage during construction due to the lack of protected flora species. It is however recommended that the permits are obtained as a precautionary measure and that a qualified botanist oversee a rapid flora search and rescue in order to address any species that may be present but that were not visible during the various site assessments.

2.4.3 Alien Invasive species

Invasive alien plants have a significant negative impact on the environment by causing direct habitat destruction, increasing the risk and intensity of wildfires, and reducing surface and sub-surface water. Landowners are under legal obligation to control alien plants occurring on their properties. Alien Invasive Plants require removal according to the Conservation of Agricultural Resources Act 43 of 1983 (CARA) and the National Environmental Management: Biodiversity Act (10 of 2004; NEMBA): Alien and Invasive Species Lists (GN R598 and GN R599 of 2014). Alien control programs are long-term management projects and a clearing plan, which includes follow up actions for rehabilitation of the cleared area, is essential. This will save time, money and significant effort. Collective management and planning with neighbours allow for more cost-effective clearing and maintenance considering aliens seeds as easily dispersed across boundaries by wind or water courses. All clearing actions should be monitored and documented to keep track of which areas are due for follow-up clearing. A general rule of thumb is to first target lightly infested areas before tackling densely invaded areas, and prioritize sensitive areas such as river banks and wetlands. Alien grasses are among the worst invaders in lowland ecosystems adjacent to farms, but are often the most difficult to detect and control.

No alien invasive species with NEMBA status occurred within the proposed site. A number of black wattle trees were noted to be present in surrounding area.

Eradication protocol

Specific eradication and management procedures must be stipulated in the EMP as to the methods to be implemented to remove and control the various alien invasive species as they tend to require species specific techniques. A comprehensive management plan should be incorporated into the EMP and a detailed action plan compiled and implemented by the ECO. All removed trees must either be removed from site or disposed of at a registered waste disposal facility. Alternatively, the plant material can be mulched using a wood chipper on site. And seed-bearing material is to be disposed of.

2.5 Fauna

The site under assessment lies within an area that is comprised of a mix of heavily invaded and secondary vegetation and is likely habitat for several transient faunal species including small mammals, reptiles and birds. Further the piles of rubble from illegal dumping may be home to reptiles.

It is not likely that the proposed development will have any significant impact on faunal species. Most of the mobile fauna are fenced out from the site and any small animals are expected to vacate the area that is to be developed once vegetation clearing and other site preparation activities commence and will seek refuge in intact natural or near-natural surrounding areas. However, as a cautious measure, the following should be implemented:

Measures should be implemented to ensure that fauna on site are not harmed during site preparation or
operational phase activities associated with the development, e.g. environmental induction process for
construction personnel.

- It is likely that any mobile animals will vacate the site once construction commences. No faunal search and rescue is likely to be required before commencement.
- All other reptile and small mammal species are extremely difficult to catch and it would be a futile attempt to try
 and relocate them. Before doing site clearing, affected areas should be thoroughly searched for tortoises, which
 must be released in a safe nearby area.
- Search and rescue operations undertaken before and during the site preparation phase will decrease the impacts considerably.

2.5.1 Permit Requirements

Permits from the relevant authority (Department of Economic Development, Environmental Affairs and Tourism) are required for the removal, translocation or destruction of protected faunal species, in terms of the Provincial Nature and Environment Conservation Ordinance (No. 19 of 1974).

3 **Impact Assessment**

Assessment of the significance of the potential impacts 3.1

3.1.1 Criteria of assigning significance to potential impacts

•	The following m	nethodology is to be applied in the specialist studies for the assessment of potential impacts.
	Criteria	Explanation
	Nature of impact	Review the type of effect that a proposed activity will have on the environment and should include "what will be affected and how?"
ı		Indicate whether the impact will be:
	Extent	(S) local and limited to the immediate area of development (the site); (I) limited to within 5 two of the development are
ı		(L) limited to within 5 km of the development; or
		(R) whether the impact may be realized regionally, nationally or even internationally. Parish the lifetime of the impact as he is at
ı		Review the lifetime of the impact, as being:
D. office		• (V) very short term (0 - 1 years),
ı	Duration	• (S) short term (1 - 5 years),
ı		• (M) medium (5 - 15 years),
ı		• (L) long term (>15 years but where the impacts will cease after the operation of the site), or
ı		(<i>P</i>) permanent. Establish whether the impact is destructive or innocuous and should be described as either:
ı		(L) low (where no environmental functions and processes are affected)
ı	Intensity	
ı	intensity	 (M) medium (where the environment continues to function but in a modified manner) or (H) high (where environmental functions and processes are altered such that they temporarily or permanently
ı		cease).
ı		Consider the likelihood of the impact occurring and should be described as:
ı		(I) improbable (low likelihood)
ı	Probability	(P) probable (distinct possibility)
ı	•	(H) highly probable (most likely) or
ı		(D) definite (impact will occur regardless of prevention measures).
	Status of the impact	Description as to whether the impact will be positive (a benefit), negative (a cost), or neutral.
	Degree of	The degree of confidence in the predictions, based on the availability of information and specialist knowledge. This
ı	confidence	should be assessed as high, medium or low.
		(L) Low: Where the impact will not have an influence on the decision or require to be significantly accommodated in the project design
	Significance	• (M) Medium: Where it could have an influence on the environment which will require modification of the project
ı		design or alternative mitigation;

3.1.2

achievable.

Significance Rating									
		Duration							
		Permanent	Long term	Medium term Short term		Very short term			
			High	Intensity					
	National	High	High	High	High	Medium			
ent	Regional	High	High	High	High	Medium			
Extent	Local	High	High	Medium	Medium	Medium			
	Site specific	Medium	Medium	Medium	Medium	Medium			
	Medium Intensity								
	National	High	High	High	Medium	Medium			
Extent	Regional	High	High	High	Medium	Medium			
E T	Local	Medium	Medium	Medium	Medium	Medium			
	Site specific	Medium	Medium	Medium	Medium	Low			
			Low I	Intensity					
	National	Medium	Medium	Medium	Medium	Medium			
ent	Regional	Medium	Medium	Medium	Medium	Medium			
Extent	Local	Medium	Medium	Medium	Medium	Low			
_	Site specific	Medium	Medium	Medium	Low	Low			

(H) High: Where it could have a 'no-go' implication for the project unless mitigation or re-design is practically

Furthermore, the following must be considered:

- 1) Impacts should be described both before and after the proposed mitigation and management measures have been implemented.
- All impacts should be evaluated for both the construction, operation and decommissioning phases of the project, where relevant.
- 3) The impact evaluation should take into consideration the cumulative effects associated with this and other facilities which are either developed or in the process of being developed in the region, if relevant.
- 4) Management actions: Where negative impacts are identified, specialists must specify practical mitigation objectives (i.e. ways of avoiding or reducing negative impacts). Where no mitigation is feasible, this should be stated and the reasons given. Where positive impacts are identified, management actions to enhance the benefit must also be recommended.

3.2 Identification of potential impacts

3.2.1 Possible impacts on biodiversity during construction and operations

Construction and operations can result in a range of negative impacts on terrestrial, marine and other aquatic ecosystems if not properly managed.

Table 3 describes impacts that may potentially occur in the site (as per DEDEAT guidelines) as well indicating the relevant EMP section. The predicted significance of these are summarised in

Table 3, where **SB** = <u>Significance BEFORE mitigation</u> and **SA** = <u>Significance AFTER mitigation</u>. No significant ancillary linear infrastructure, such as roads, conveyors, power lines, pipelines and railways, which can impact on biodiversity and ecosystem services are expected other than minor access roads.

3.2.2 Summary of actions, activities, or processes that have sufficiently significant impacts to require mitigation

The main impacts as a result of the proposed activity include the following:

- 1. <u>Permanent or temporary loss of vegetation cover as a result of site clearing.</u> Site clearing before construction will result in the blanket clearing of vegetation within the affected footprint only.
- 2. <u>Loss of species of special concern during pre-construction site clearing activities.</u> Few species of special concern are present within the affected area, which will be destroyed during site preparation.
- 3. <u>Susceptibility of some areas to erosion as a result of construction related disturbances.</u> Removal of vegetation cover and soil disturbance may result in some areas being temporarily susceptible to soil erosion.
- 4. <u>Susceptibility of post construction disturbed areas to invasion by exotic and alien species.</u> Post construction disturbed areas having no vegetation cover are often susceptible to invasion by weedy and alien species, which can not only become invasive but also prevent natural flora from becoming established.
- 5. <u>Disturbances to ecological processes</u>. Activity may result in disturbances to surrounding ecological processes.
- 6. Loss of Faunal Habitat: Activity will result in the loss of habitat for faunal species.
- 7. <u>Loss of faunal SSC due to construction activities:</u> Activities associated with bush clearing and site subsequent preparation, killing of perceived dangerous fauna, may lead to increased mortalities among faunal species.

3.2.3 Potential cumulative impacts

No cumulative impacts are expected because of the development of the site, due to the limited disturbance area.

Table 3: Summary indicating significance of potential impacts (SB = Significance BEFORE Mitigation; SA = Significance AFTER Mitigation)

Impact	Comment	Extent	Duration	Intensity	Probability	SB	SA
Indigenous vegetation cover loss	The permanent or temporary loss of vegetation cover as a result of site clearing is likely to be high during construction, however the species currently present are common grasses and invasive alien species.	Site	Long	Moderate	Definite	Low	Negligible
Loss of flora species of special concern	Loss of species of special concern during pre-construction site clearing activities	Site	Long	Low	Definite	Low	Negligible
Loss of faunal habitat	Activity will result in the loss of habitat for faunal species	Site	Long	Moderate	Definite	Low	Negligible
Loss of faunal species	Activities associated with bush clearing and ploughing, killing of perceived dangerous fauna, may lead to increased mortalities among faunal species	Site	Long	Low	Unlikely	Low	Negligible
Alien species invasion	Susceptibility of post construction disturbed areas to invasion by exotic and alien species	Site	Long	High	Probable	Moderate	Moderate
Erosion	Due to the flat nature of the site the risk of erosion resulting from loss of vegetation cover is minimal.	Site	Short	Low	Unlikely	Low	Negligible
Disturbances to ecological processes	Disturbances to ecological processes	Site	Short	Low	Probable	Low	Negligible
OVERALL						Low	Negligible

4 Mitigation and Management

The following mitigation measures are recommended:

Impact	Mitigation Measures
Vegetation	Blanket clearing of vegetation will be limited to the development footprint. No clearing outside of the site will take place, except for construction of the access road and installation of other services, if necessary.
Flora	Any permits to be acquired beforehand. Flora and fauna search and rescue is unlikely to be required as the probability of finding any species of conservation concern is negligible.
Alien species	Alien trees must be removed from the site as per NEMBA requirements. A suitable weed management strategy to be implemented in construction and operation phases to prevent the spread of weeds into adjacent areas. After clearing is completed, an appropriate cover grass should be planted to minimise risk of weed regrowth.
Erosion	Suitable measures must be implemented in areas that are susceptible to erosion, including but not limited to gabions and runoff diversion berms (if necessary). Areas must be rehabilitated and a suitable grass cover planted once construction is completed.
Ecological Processes	Blanket clearing of vegetation must be limited to the footprint
Faunal Habitat	Blanket clearing of vegetation must be limited to the footprint.
Faunal Species	A faunal search and rescue may be undertaken before bush clearing by a competent person, especially for reptiles, if deemed necessary on commencement.

4.1 Vegetation and Flora Clearing and Relocation Plan

The following flora relocation plan is recommended:

- Once the site development plan has been determined a botanist should be consulted in order to undertake a
 rapid screening of the site in order to determine if any species require relocation that were not present during
 this assessment. This is to allow for any species that may come up subsequent to this assessment being
 conducted.
- 2. If necessary, any flora search and rescue is to be conducted before vegetation clearing takes place.
- 3. A permit may be required, depending of the findings of the above before site clearing commences, but is unlikely.

5 Conclusions

The following conclusions have been made:"

- 1. The site is relatively flat and is suitable for the proposed development concept.
- 2. No noteworthy or conservation worthy vegetation or species are present within the site, which can be regarded as being transformed.
- 3. Vegetation on site is a mixture of secondary grasses and ruderal weeds which is mowed regularly. Historically it may have been used for livestock grazing (more than 10 years previously).
- 4. The national vegetation unit is not represented in the species present as a result of grazing and mowing over many years.
- 5. The vegetation unit threat status is Least concern and no designated Critical Biodiversity Areas or Ecological Process Areas will be affected.
- 6. The site falls just within 5 km of The Loerie Nature Reserve, however due to the transformed nature of the site, development will have no consequences to the nature reserve or ecological processes.
- 7. No further clearing into the thicket/fynbos surrounding the drainage line to the west of the facility should be undertaken.

8. The current vegetation on site is secondary and a result of rehabilitation as well as secondary colonisation of common grassy species and weeds from surrounding areas. It should be noted that the site may have had fynbos elements in the past and if left over a long time period, with no intervention, more elements of surrounding vegetation may colonise the site through the process of succession, however due to the change in surrounding conditions it is unlikely to attain its original state.

In conclusion, based on this ecological assessment, the proposed expansion is unlikely to have any direct significant ecological impacts to the terrestrial environment if the recommendations of this report are adhered to, including implementation of an Environmental management Plan attached as Annexure B.

6 References

- 1. Acocks, J. P. H. 1988. Veld Types of South Africa. Memoirs of the Botanical Survey of South Africa, No 57. Botanical Research Institute, Department of Agriculture and Water Supply, South Africa.
- 2. Batten, H., and Bokelmann, H. 2001. Eastern Cape: South African Wild Flower Guide 11. The Botanical Society of South Africa. pp 306.
- Berliner D. & Desmet P. 2007. Eastern Cape Biodiversity Conservation Plan: Technical Report. Department of Water Affairs and Forestry Project No 2005-012, Pretoria. 1 August 2007
- 4. Bourquin, O. 1987. The recent geographical range extension of Hemidactylus mabouia mabouia. Lammergeyer 38: 12-14.
- 5. Branch, W. R. and H. Braack, 1987. The reptiles and amphibians of the Addo Elephant National Park. Koedoe 30: 61 112.
- 6. Branch, W.R. (ed.) 1988. South African Red Data Book Reptiles and Amphibians. South African National Science Programme Report 151: i-iv, 242p.
- 7. Branch, W.R., 1998a. Field Guide to the Snakes and other Reptiles of Southern Africa. Rev ed. Struiks Publ., Cape Town, 399 pp, num. maps, 112 col. pls.
- 8. Bromilow, C. 2001. Problem Plants of South Africa. A Guide to the Identification and Control of More than 300 Invasive Plants and Other Weeds. Briza Publications. pp 258
- 9. Bruton, M. N., and Gess, F. W. 1988. Towards and Environmental Plan for the Eastern Cape. Conference proceedings from Rhodes University. Grocott and Sherry, Grahamstown.
- De Villiers C.C., Driver A., Clark B., Euston-Brown D.I.W., Day E.G., Job N., Helme N.A., Holmes P.M., Brownlie S. and Rebelo A.B. 2005. Fynbos Forum Ecosystem Guidelines for Environmental Assessment in the Western Cape. Fynbos Forum and Botanical Society of South Africa, Kirstenbosch, 94p.
- 11. Friedmann, Y. and Daly, B. (eds.) 2004. Red Data Book of the Mammals of South Africa: A Conservation Assessment. CBSG Southern Africa, Conservation Breeding Specialist Group (SSG/IUCN), Endangered Wildlife Trust, South Africa. 722p.
- 12. Fuggle, R. F. and Rabie, M. A. 2003. Environmental Management in South Africa. Juta & Co, Johannesburg.
- 13. Gledhill, E. 1981. Veldblomme van Oos-Kaapland. The Department of Nature and Environmental Conservation of the Cape Province Administration. Galvin and Sales, Cape Town.
- 14. Golding, J. (Ed.) 2002. Southern African Plant Red Data Lists. Southern African Botanical Diversity Network Report No 14.
- 15. Henderson, L. 2001. Alien Weeds and Invasive Plants. Plant Protection Research Institute Handbook No 12. Agricultural Research Council. pp 300.
- 16. Henning, G.A., Terblanche, R.F. and Ball, J.B (eds) 2009. South African Red Data Book: Butterflies. SANBI Biodiversity Series 13. South African National Biodiversity Institute, Pretoria.
- 17. Hilton-Taylor, C. 1996. Red Data List of Southern African Plants. National Botanical Institute...

- 18. Köpke, D. 1988. The Climate of the Eastern Cape. In: Bruton, M. N., and Gess, F. W. (Eds). Towards and Environmental Plan for the Eastern Cape. Conference proceedings from Rhodes University. Grocott and Sherry, Grahamstown.
- Low, A. B., and Rebelo, A. 1988. Vegetation of South Africa, Lesotho and Swaziland. A Companion to the Vegetation Map of South Africa, Lesotho and Swaziland. Department of Environmental Affairs and Tourism, Pretoria.
- Minter, L.R., Burger, M., Harrison, J.A., Braack, H.H., Bishop, P.J & Kloepfer, D. (eds.) 2004. Atlas and Red Data Book of the Frogs of South Africa, Lesotho and Swaziland, SI/MAB Series 9. Smithsonian Institute, Washington D.C., 360p.
- 21. Pienaar, K. 2000. The South African What Flower is That? Struik Publishers (Pty) Ltd. Cape Town.
- 22. Pierce, S. M. 2003. The STEP Handbook. Integrating the natural environment into land use decisions at the municipal level: towards sustainable development. Terrestrial Ecological Research Unit Report No 47. University of Port Elizabeth, South Africa.
- 23. Pierce SM and Mader AD. 2006. The STEP Handbook. Integrating the natural environment into land use decisions at the municipal level: towards sustainable development. Centre for African Conservation Ecology (ACE). Report Number 47 (Second Edition). Nelson Mandela Metropolitan University, South Africa.
- 24. Rouget, M., Reyers, B., Jonas, Z., Desmet, P., Driver, A., Maze, K., Egoh, B. & Cowling, R.M. 2004. South African National Spatial Biodiversity Assessment 2004: Technical Report. Volume 1: Terrestrial Component. Pretoria: South African National Biodiversity Institute. Skead, C.J. 2007. Historical incidence of the larger land mammals in the broader Eastern Cape. 2nd ed. (eds. Boshoff, A.F., Kerley, G.I.H. and Lloyd, P.H.), Port Elizabeth, Centre for African Conservation Ecology, Nelson Mandela Metropolitan University, 570 p.
- Soil Classification Working Group (SCWG), 1991. Soil Classification, A Taxonomic System for South Africa. Memoirs on the Agricultural Natural Resources of South Africa, No 15. Department of Agricultural Development, Pretoria.
- 26. Stirton, C. H. 1987. Plant Invaders: Beautiful, but Dangerous. The Department of Nature and Environmental Conservation of the Cape Province Administration. Galvin and Sales, Cape Town.
- 27. Vlok, J, H, J., Euston-Brown, D.I.W. 2002. The patterns within, and the ecological processes that sustain, the subtropical thicket vegetation in the planning domain for the Subtropical Thicket Ecosystem Planning (STEP) project. TERU Report 40. University of Port Elizabeth.
- 28. Weather Bureau. 1988. Climate of South Africa Climate statistics up to 1984 (WB40). Government Printer, Pretoria.

7 Appendix A: Site Photographic Record





Figure 1 Figure 2





Figure 3 Figure 4





Figure 5 Figure 6



Figure 7: Affected site



Engineering Advice and Services

Figure 8: Affected site



Figure 9: Affected site



Figure 10: Affected site



Figure 11: Affected site

Figure 12: Affected site



Engineering Advice and Services

Figure 13: Surrounding area

Mariant

Significant Advice and Services

Figure 14: Surrounding area



Figure 15: Surrounding area



Figure 16: Surrounding area



Figure 17: Surrounding area

Figure 18: Surrounding area



Figure 19: Surrounding area



Figure 20: Surrounding area



Figure 21: Surrounding area



Figure 22: Surrounding area



Figure 23: Surrounding area



Figure 24: Surrounding area

8 Appendix B: Environmental Management Plan

This Environmental Management Plan (EMP) contains guidelines, operating procedures and rehabilitation control requirements, which will be binding on the holder of the environmental authorisation after approval of the EMP.

The impacts identified and listed in Table 1 of the previous chapter will be managed / controlled as set out under mitigating measures and as detailed in this part for the more significant impacts during the operational phase.

8.1 Biodiversity Requirements

Protection of Flora and Fauna

- Search and rescue operations for Red List Species <u>must</u> be undertaken before the commencement of site clearing activities.
- Indigenous vegetation encountered on the sites are to be conserved and left intact.
- It is important that clearing activities are kept to the minimum and take place in a phased manner. This allows animal species to move into safe areas and prevents wind and water erosion of the cleared areas.
- Stripped vegetation <u>should</u> be temporarily stored during operations and to be used later to stabilise slopes. This excludes exotic invasive species.
- No animals are to be harmed or killed during the course of operations.
- Workers are NOT allowed to collect any flora or snare any faunal species. All flora and fauna remain the property
 of the land owner and *must* not be disturbed, upset or used without their expressed consent.
- It is the responsibility of the Contractor to provide sufficient fuel for cooking and heated as needed by the staff.
- No domestic animals are permitted on the sites.
- Trees and shrubs that are directly affected by the operations may be felled or cleared but only by the expressed written permission of the ECO.
- Weeds and alien species <u>must</u> be cleared by hand before the rehabilitation phase of the areas. Removal of alien plants are to be done according to the Working for Water Guidelines.
- The Contractor is responsible for the removal of alien species within all areas disturbed during construction activities. Disturbed areas include (but are not limited to) access roads, construction camps, site areas and temporary storage areas.
- In consultation with relevant authorities, the Engineer my order the removal of alien plants (when necessary). Areas within the confines of the site are to be included.
- All alien plant material (including brushwood and seeds) should be removed from site and disposed of at a
 registered waste disposal site. Should brushwood be utilised for soil stabilization or mulching, it must be seed
 free.
- Rehabilitation of vegetation of the site <u>must</u> be done as described in the Rehabilitation Plans.

<u>Fires</u>

- The Contractor must ensure that an emergency preparedness plan is in place in order to fight accidental fires or veld fires, should they occur. The adjacent land owners/users/managers should also be informed or otherwise involved.
- Enclosed areas for food preparation should be provided and the Contractor must strictly prohibit the use of open fires for cooking and heating purposes.
- The use of branches of trees and shrubs for fire-making must be strictly prohibited.
- The Contractor should take all reasonable and active steps to avoid increasing the risk of fire through their activities on-site. No fires may be lit except at places approved by the ECO.
- The Contractor must ensure that the basic fire-fighting equipment is to the satisfaction of the Local Emergency Services.

- The Contractor must supply all living quarters, site offices, kitchen areas, workshop areas, materials, stores and any other relevant areas with tested and approved fire-fighting equipment.
- Fires and "hot work" must be restricted to demarcated areas.
- A braai facility may be considered at the discretion of the Contractor and in consultation with the ECO. The area
 must be away from flammable stores. All events must be under management's supervision and a fire extinguisher
 will be immediately available. "Low-smoke" fuels must be used (e.g. charcoal) and smoke control regulations, if
 applicable, must be considered.
- The Contractor must take precautions when working with welding or grinding equipment near potential sources of combustion. Such precautions include having a suitable, tested and approved fire extinguisher immediately at hand and the use of welding curtains.

Soil Aspects

- Sufficient topsoil must be stored for later use during decommissioning, particularly from outcrop areas.
- Topsoil shall be removed from all areas where physical disturbance of the surface will occur.
- All available topsoil shall be removed after consultation with the botanist and horticulturalist prior to commencement of any operations.
- The removed topsoil shall be stored on high ground within the site footprint outside the 1:50 flood level within demarcated areas.
- Topsoil shall be kept separate from overburden and shall not be used for building or maintenance of roads.
- The stockpiled topsoil shall be protected from being blown away or being eroded. The application of a suitable grass seed/runner mix will facilitate this and reduce the minimise weeds.

Dust

- To manage complaints relation to impacts on the nearby communities, a dust register will be developed.
- If required, water spray vehicles will be used to control wind cause by strong winds during activities on the works.
- No over-watering of the site or road surfaces.
- Wind screens should be used to reduce wind and dust in open areas.

8.1.1 Infrastructural Requirements

Topsoil

- Topsoil shall be removed from all areas where physical disturbance of the surface will occur.
- All available topsoil shall be removed after consultation with the Regional Manager prior to commencement of any operations.
- The removed topsoil shall be stored on high ground within the footprint outside the 1:50 flood level within demarcated areas (Appendix 1)
- Topsoil shall be kept separate from overburden and shall not be used for building or maintenance of roads.
- The stockpiled topsoil shall be protected from being blown away or being eroded. The use of a suitable grass seed/runner mix will facilitate soil protection and minimise weeds/weed growth.

Stormwater and Erosion Control

- Stormwater Management Plans must be developed for the site and should include the following:
 - The management of stormwater during construction.
 - The installation of stormwater and erosion control infrastructure.
 - The management of infrastructure after completion of construction.
- Temporary drainage works may be required to prevent stormwater to prevent silt laden surface water from
 draining into river systems in proximity to the site. Stormwater must be prevented from entering or running off
 site.

- To ensure that site are not subjected to excessive erosion and capable of drainage runoff with minimum risk of scour, their slopes should be profiled at a maximum 1:3 gradient.
- Diversion channels should be constructed ahead of the open cuts, and above emplacement areas and stockpiles
 to intercept clean runoff and divert it around disturbed areas into the natural drainage system downstream of the
 site.
- Rehabilitation is necessary to control erosion and sedimentation of all eroded areas (where works will take place).
- Existing vegetation must be retained as far as possible to minimise erosion problems.
- It is importation that the rehabilitation of site are planned and completed in such a way that the runoff water will not cause erosion.
- Visual inspections will be done on a regular basis with regard to the stability of water control structure, erosion and siltation.
- Sediment-laden runoff from cleared areas must be prevented from entering rivers and streams.
- No river or surface water may be affected by silt emanating from the site.

Site Office / Camp Sites

 No site offices or camp sites will be constructed on the site under current operating conditions, existing structures will be used.

Operating Procedures in the Site

- Construction shall only take place within the approved demarcated site.
- Construction may be limited to the areas indicated by the Regional Manager on assessment of the application.
- The holder of the environmental authorisation shall ensure that operations take place only in the demarcated areas as described in this report.
- Watering to minimise the effect of dust generation should be carried out as frequently as necessary. Noise should also be kept within reason.
- No workers will be allowed to damage or collect any indigenous plant or snare any animal.
- Grass and vegetation of the immediate environment, or adapted grass / vegetation will be re-established on completion of construction activities, where applicable.
- No firewood to be collected on site and the lighting of fires must be prohibited.
- Cognisance is to be taken of the potential for endangered species occurring in the area. It is considered unlikely, however, that these species will be affected by the proposed activity, or the access road.

Excavations

Whenever any excavation is undertaken, the following procedures shall be adhered to:

- Topsoil shall be handled as described in this EMP.
- Excavations shall take place only within the approved demarcated site.
- Excavations must follow the contour lines where possible.
- The construction site will not be left in any way to deteriorate into an unacceptable state.
- The excavated area must serve as a final depositing area for waste rock and overburden during the rehabilitation process.
- Once excavations have been filled with overburden, rocks and coarse natural materials and profiled with acceptable contours (including erosion control measures), the previous stored topsoil shall be returned to its original depth over the area.
- The area shall be fertilised if necessary to allow vegetation to establish rapidly. The site shall be seeded with a local or adapted indigenous seed mix in order to propagate the locally occurring flora.

Rehabilitation of Processing and Excavation Areas

- On completion of construction, the surface of the processing areas especially if compacted due to hauling and dumping operations shall be scarified to a depth of at least 200 mm and graded to an even surface condition and the previously stored topsoil will be returned to its original depth over the area.
- The area shall be fertilised if necessary to allow vegetation to establish rapidly. The site shall be seeded with suitable grasses and local indigenous seed mix.
- Excavations may be used for the dumping of construction wastes. This shall be done in such a way as to aid rehabilitation.
- Waste (non-biodegradable refuse) will not be permitted to be deposited in the excavations.
- If a reasonable assessment indicates that the re-establishment of vegetation is unacceptably slow, the Regional Manager may require that the soil be analysed and any deleterious effects on the soil arising from the activity, be corrected and the area be seeded with a vegetation seed mix to his or her satisfaction. This must be done in conjunction with the ECO.
- Final rehabilitation must comply with the requirements mention in the Rehabilitation Plan.

8.1.2 Final Rehabilitation

Rehabilitation Objective

The overall objective of the rehabilitation plan is to minimize adverse environmental impacts associated with the activity whilst maximizing the future utilization of the property. Significant aspects to be borne in mind in this regard is visibility of the development, revegetation of the footprint and stability and environmental risk. The depression and immediate area of the working must also be free of alien vegetation.

Additional broad rehabilitation strategies / objectives include the following:

- Rehabilitating the worked-out areas to take place concurrently within prescribed framework established in the EMP.
- All infrastructure, equipment, plant and other items used during the construction period will be removed from the site
- Waste material of any description, including scrap, rubble and tyres, will be removed entirely from the site and disposed of at a recognised landfill facility. It will not be permitted to be buried or burned on site.
- Final rehabilitation shall be completed within a period specified by the Regional Manager.

Topsoil and Subsoil Replacement

Topsoil and subsoil will be stripped separately during construction. The topsoil and subsoil removed from the initial cut will be stockpiled separately and only used in rehabilitation work towards the end of the operation. This is in contract to the gravel activity where rehabilitation and topsoil replacement was earmarked at the completion of each phase.

Stripped overburden will be backfilled into the worked-out areas where needed. Stripped topsoil will be spread over the re-profiled areas to an adequate depth to encourage plant regrowth. The vegetative cover will be stripped with the thin topsoil layer to provide organic matter to the relayed material and to ensure that the seed store contained in the topsoil is not diminished. Reseeding may be required should the stockpiles stand for too long and be considered barren from a seed bank point of view. Stockpiles should ideally be stored for no longer than a year.

The topsoil and overburden will be keyed into the reprofiled surfaces to ensure that they are not eroded or washed away. The topsoiled surface will be left fairly rough to enhance seedling establishment, reduce water runoff and increase infiltration.

Revegetation

All prepared surfaces will be seeded with suitable grass species to provide an initial ground cover and stabilize the soil surface.

Kikuyu grass may not be utilised and any sods must utilise indigenous species such as *Cynodon dactylon*. As a guide, the following is recommended, however this can be adjusted dependant on seed availability in consultation with a suitably qualified specialist. Different seed mixes to be applied for winter and summer months as follows:

a. Eragrostis tef.
b. Eragrostis curvula:
c. Panicum maximum:
d. Chloris gayana:
e. Cenchrus ciliaris:
f. Cynodon dactylon:
3 kg/ha
5 kg/ha
8 kg/ha
10 kg/ha

The overall revegetation plan will, therefore, be as follows:

- Ameliorate the aesthetic impact of the site
- Stabilise disturbed soil and rock faces
- Minimize surface erosion and consequent siltation of natural water course located on site
- Control wind-blown dust problems
- Enhance the physical properties of the soil
- Re-establish nutrient cycling
- Re-establish a stable ecological system

Every effort must be made to avoid unnecessary disturbance of the natural vegetation during operations.

Drainage and Erosion Control

To control the drainage and erosion at site the following procedures will be adopted:

- Areas works are complete should be rehabilitated immediately.
- Areas to be disturbed in future activities will be kept as small as possible (i.e. conducting the operations in phases), thereby limiting the scale of erosion.
- Slopes will be profiled to ensure that they are not subjected to excessive erosion but capable of drainage runoff with minimum risk of scour (maximum 1:3 gradient).
- All existing disturbed areas will be re-vegetated to control erosion and sedimentation
- Existing vegetation will be retained as far as possible to minimize erosion problems.

•

Visual Impacts Amelioration

The overall visual impact of the proposed activities will be minimised by the following mitigating measures:

- Confining the footprint to an area as small as possible
- Re-topsoiling and vegetating all disturbed areas

8.1.3 Monitoring and Reporting

Adequate management, maintenance and monitoring will be carried out annually by the applicant to ensure successful rehabilitation of the property until a closure certificate is obtained.

To minimise adverse environmental impacts associated with operations it is intended to adopt a progressive rehabilitation programme, which will entail carrying out the proposed rehabilitation procedures concurrently with activity.

8.1.4 Closure objectives and their extent of alignment to the pre-construction environment

Closure Objectives

The closure of the site will involve removal of all debris and rehabilitation of areas not rehabilitated during the operational phases of the project. This will comprise the scarification of compacted areas, reshaping of areas, topsoiling and regenerating all prepared surfaces.

Appendix C: Flora and Fauna species

Botanical Name	Family Name	Status**	Present	Growth Form
FLORA				
Agathosma mucronulata	RUTACEAE	PNCO		Low Shrubs
Agathosma pilifera	RUTACEAE	PNCO		Low Shrubs
Agathosma puberula	RUTACEAE	PNCO		Low Shrubs
Agathosma spinosa	RUTACEAE	PNCO		Low Shrubs
Alepidea capensis	APIACEAE			Herbs
Aloe ferox	ASPHODELACEAE	PNCO		Succulent Tree
Annesorhiza thunbergii	APIACEAE	End		Herbs
Anthochortus crinalis	RESTIONACEAE	PNCO		Graminoids
Argyrolobium parviflorum	FABACEAE	End		Low Shrubs
Argyrolobium trifoliatum	FABACEAE	End		Low Shrubs
Aspalathus fourcadei	FABACEAE			Low Shrubs
Aspalathus kougaensis	FABACEAE			Tall Shrubs
Aspalathus nivea	FABACEAE			Tall Shrubs
Aster laevigatus	ASTERACEAE	End		Herbs
Bobartia orientalis subsp. orientalis	IRIDACEAE	PNCO		Geophytic Herbs
Brachiaria serrata	POACEAE			Graminoids
Cannomois scirpoides	RESTIONACEAE	PNCO		Graminoids
Cannomois virgata	RESTIONACEAE	PNCO		Graminoids
Centella didymocarpa	APIACEAE	End		Herbs
Centella virgata	APIACEAE			Herbs
Cliffortia drepanoides	ROSACEAE			Low Shrubs
Clutia alaternoides	EUPHORBIACEAE	PNCO		Low Shrubs
Clutia polifolia	EUPHORBIACEAE	PNCO		Low Shrubs
Cullumia cirsioides	ASTERACEAE	End		Low Shrubs
Cymbopogon marginatus	POACEAE			Graminoids
Cyrtanthus flammosus	AMARYLLIDACEAE	End, PNCO		Geophytic Herbs
Cyrtanthus labiatus	AMARYLLIDACEAE	End, PNCO		Geophytic Herbs
Cyrtanthus montanus	AMARYLLIDACEAE	End, PNCO		Geophytic Herbs
Digitaria eriantha	POACEAE			Graminoids
Diheteropogon filifolius	POACEAE			Graminoids
Diosma prama	RUTACEAE	PNCO		Low Shrubs
Diosma rourkei	RUTACEAE	PNCO		Low Shrubs
Disparago ericoides	ASTERACEAE			Low Shrubs
Dodonaea viscosa var. angustifolia	SAPINDACEAE			Tall Shrubs
Eragrostis curvula	POACEAE			Graminoids
Erica demissa	ERICACEAE	PNCO		Low Shrubs
Erica pectinifolia	ERICACEAE	PNCO		Low Shrubs
Erica sparsa	ERICACEAE	PNCO		Low Shrubs
Erica thamnoides	ERICACEAE	PNCO		Low Shrubs
Eriocephalus tenuipes	ASTERACEAE	End		Low Shrubs
Euchaetis vallis-simiae	RUTACEAE	End, PNCO		Low Shrubs
Euryops euryopoides	ASTERACEAE			Low Shrubs
Freylinia crispa	SCROPHULARIACEAE	End		Tall Shrub
Gasteria glauca	ASPHODELACEAE	End, PNCO		Succulent Herb
Gazania krebsiana subsp. krebsiana	ASTERACEAE			Herbs
Geissorhiza roseoalba	IRIDACEAE	PNCO		Geophytic Herbs
Gladiolus uitenhagensis	IRIDACEAE	End, PNCO		Geophytic Herbs
Helichrysum felinum	ASTERACEAE			Herbs

Botanical Name	Family Name	Status**	Present	Growth Form
FLORA				•
Helichrysum teretifolium	ASTERACEAE			Low Shrubs
Heteropogon contortus	POACEAE			Graminoids
Hypodiscus albo-aristatus	RESTIONACEAE	PNCO		Graminoids
Hypodiscus striatus	RESTIONACEAE	PNCO		Graminoids
Hypodiscus synchroolepis	RESTIONACEAE	PNCO		Graminoids
Ischyrolepis capensis	RESTIONACEAE	PNCO		Graminoids
Ischyrolepis gaudichaudiana	RESTIONACEAE	PNCO		Graminoids
Knowltonia capensis	RANUNCULACEAE			Herbs
Lampranthus lavisii	MESEMBRYANTHEMACEAE	End		Succulent Shrub
Leucadendron salignum	PROTEACEAE	PNCO		Low Shrubs
Leucospermum cuneiforme	PROTEACEAE	PNCO		Low Shrubs
Mastersiella purpurea	RESTIONACEAE	PNCO		Graminoids
Melinis repens subsp. repens	POACEAE			Graminoids
Merxmuellera papposa	POACEAE			Graminoids
Merxmuellera stricta	POACEAE			Graminoids
Otholobium carneum	FABACEAE			Low Shrubs
Passerina obtusifolia	THYMELAEACEAE			Low Shrubs
Passerina pendula	THYMELAEACEAE			Low Shrubs
Pentameris distichophylla	POACEAE			Graminoids
Pentaschistis eriostoma	POACEAE			Graminoids
Pentaschistis pallida	POACEAE			Graminoids
Peucedanum dregeanum	APIACEAE	End		Herbs
Phylica axillaris	RHAMNACEAE			Low Shrubs
Phylica lachneaeoides	RHAMNACEAE			Low Shrubs
Polygala myrtifolia	POLYGALACEAE			Low Shrubs
Protea foliosa	PROTEACEAE	PNCO		Low Shrubs
Protea nitida	PROTEACEAE	PNCO		Small Tree
Pteronia incana	ASTERACEAE			Low Shrubs
Restio triticeus	RESTIONACEAE	PNCO		Graminoids
Restio vallis-simius	RESTIONACEAE	End, PNCO		Graminoid
Rhodocoma fruticosa	RESTIONACEAE	PNCO		Graminoids
Stoebe plumosa	ASTERACEAE			Low Shrubs
Sutera cinerea	SCROPHULARIACEAE	End		Low Shrubs
Tephrosia capensis	FABACEAE			Low Shrubs
Tetraria capillacea	CYPERACEAE			Graminoids
Tetraria cuspidata	CYPERACEAE			Graminoids
Tetraria fourcadei	CYPERACEAE			Graminoids
Tetraria involucrata	CYPERACEAE			Graminoids
Thamnochortus fruticosus	RESTIONACEAE	PNCO		Graminoids
Themeda triandra	POACEAE			Graminoids
Trachypogon spicatus	POACEAE			Graminoids
Tristachya leucothrix	POACEAE			Graminoids
Watsonia meriana	IRIDACEAE	PNCO		Geophytic Herbs

Scientific Name	Family	Status	Common Name
FAUNA			
Mammals			
Philantomba monticola	Bovidae	Vulnerable (2016)	Blue Duiker
Tragelaphus scriptus	Bovidae	Least Concern	Bushbuck

Scientific Name	Family	Status	Common Name
FAUNA			
Canis mesomelas	Canidae	Least Concern (2016)	Black-backed Jackal
Papio ursinus	Cercopithecidae	Least Concern (2016)	Chacma Baboon
Amblysomus hottentotus	Chrysochloridae	Least Concern (2016)	Hottentot Golden Mole
Caracal caracal	Felidae	Least Concern (2016)	Caracal
Graphiurus (Graphiurus) murinus	Gliridae	Least Concern	Forest African Dormouse
Herpestes pulverulentus	Herpestidae	Least Concern (2016)	Cape Gray Mongoose
Aethomys namaquensis	Muridae	Least Concern	Namaqua Rock Mouse
Grammomys dolichurus	Muridae	Least Concern (2016)	Common Grammomys
Mastomys natalensis	Muridae	Least Concern (2016)	Natal Mastomys
Rattus rattus	Muridae	Least Concern	Roof Rat
Rhabdomys pumilio	Muridae	Least Concern (2016)	Xeric Four-striped Grass Rat
Orycteropus afer	Orycteropodidae	Least Concern (2016)	Aardvark
Reptiles	L		
Agama atra	Agamidae	Least Concern (SARCA 2014)	Southern Rock Agama
Bradypodion taeniabronchum	Chamaeleonidae	Endangered (SARCA 2014)	Elandsberg Dwarf Chameleon
Bradypodion ventrale	Chamaeleonidae	Least Concern (SARCA 2014)	Eastern Cape Dwarf Chameleon
Crotaphopeltis hotamboeia	Colubridae	Least Concern (SARCA 2014)	Red-lipped Snake
Dasypeltis scabra	Colubridae	Least Concern (SARCA 2014)	Rhombic Egg-eater
Dispholidus typus typus	Colubridae	Least Concern (SARCA 2014)	Boomslang
Chamaesaura anguina anguina	Cordylidae	Least Concern (SARCA 2014)	Cape Grass Lizard
Pseudocordylus microlepidotus microlepidotus	Cordylidae	Least Concern (SARCA 2014)	Cape Crag Lizard
Naja nivea	Elapidae	Least Concern (SARCA 2014)	Cape Cobra
Pachydactylus maculatus	Gekkonidae	Least Concern (SARCA 2014)	Spotted Gecko
Tetradactylus seps	Gerrhosauridae	Least Concern (SARCA 2014)	Short-legged Seps
Tropidosaura gularis	Lacertidae	Least Concern (SARCA 2014)	Cape Mountain Lizard
Boaedon capensis	Lamprophiidae	Least Concern (SARCA 2014)	Brown House Snake
Duberria lutrix lutrix	Lamprophiidae	Least Concern (SARCA 2014)	South African Slug-eater
Homoroselaps lacteus	Lamprophiidae	Least Concern (SARCA 2014)	Spotted Harlequin Snake
Lycodonomorphus inornatus	Lamprophiidae	Least Concern (SARCA 2014)	Olive House Snake
Lycodonomorphus rufulus	Lamprophiidae	Least Concern (SARCA 2014)	Brown Water Snake
Lycophidion capense capense	Lamprophiidae	Least Concern (SARCA 2014)	Cape Wolf Snake
Psammophylax rhombeatus	Lamprophiidae	Least Concern (SARCA 2014)	Spotted Grass Snake
Pelomedusa subrufa	Pelomedusidae	Least Concern (SARCA 2014)	Central Marsh Terrapin
Acontias gracilicauda	Scincidae	Least Concern (SARCA 2014)	Thin-tailed Legless Skink
Acontias meleagris	Scincidae	Least Concern (SARCA 2014)	Cape Legless Skink
Acontias orientalis	Scincidae	Least Concern (SARCA 2014)	Eastern Legless Skink
Trachylepis capensis	Scincidae	Least Concern (SARCA 2014)	Cape Skink
Trachylepis homalocephala	Scincidae	Least Concern (SARCA 2014)	Red-sided Skink
Trachylepis varia sensu lato	Scincidae	Least Concern (SARCA 2014)	Common Variable Skink Complex
Chersina angulata	Testudinidae	Least Concern (SARCA 2014)	Angulate Tortoise
Homopus areolatus	Testudinidae	Least Concern (SARCA 2014)	Parrot-beaked Tortoise
Stigmochelys pardalis	Testudinidae	Least Concern (SARCA 2014)	Leopard Tortoise

Scientific Name	Family	Status	Common Name
FAUNA		,	
Varanus niloticus	Varanidae	Least Concern (SARCA 2014)	Water Monitor
Bitis arietans arietans	Viperidae	Least Concern (SARCA 2014)	Puff Adder
Causus rhombeatus	Viperidae	Least Concern (SARCA 2014)	Rhombic Night Adder
Amphibians			
Breviceps adspersus	Brevicepitidae	Least Concern	Bushveld Rain Frog
Sclerophrys capensis	Bufonidae	Least Concern	Raucous Toad
Sclerophrys pardalis	Bufonidae	Least Concern	Eastern Leopard Toad
Heleophryne hewitti	Heleophrynidae	Critically Endangered	Hewitt's Ghost Frog
Hyperolius marmoratus	Hyperoliidae	Least Concern (IUCN ver 3.1, 2013)	Painted Reed Frog
Kassina senegalensis	Hyperoliidae	Least Concern	Bubbling Kassina
Semnodactylus wealii	Hyperoliidae	Least Concern	Rattling Frog
Xenopus laevis	Pipidae	Least Concern	Common Platanna
Amietia delalandii	Pyxicephalidae	Least Concern (2017)	Delalande's River Frog
Amietia fuscigula	Pyxicephalidae	Least Concern (2017)	Cape River Frog
Cacosternum boettgeri	Pyxicephalidae	Least Concern (2013)	Common Caco
Cacosternum nanum	Pyxicephalidae	Least Concern (2013)	Bronze Caco
Strongylopus fasciatus	Pyxicephalidae	Least Concern	Striped Stream Frog
Strongylopus grayii	Pyxicephalidae	Least Concern	Clicking Stream Frog
Invertebrates			
Scorpions		T.o.P.S.	
Baboon Spiders (All)		T.o.P.S.	
Butterflies			
None of concern			

^{**}PNCO – Provincial Nature Conservation Ordinance (19 of 1974); NFA – National Forests Act; End – EndemicT.o.P.S. Threatened or Protected Species.

9 Appendix D: Specialist CV, SACNASP Registration and Declaration

Name of firmEngineering Advice & Services (Pty) LtdName of staffJAMIE ROBERT CLAUDE POTE

ID Number 740515 5152 089

Profession Registered Ecological Scientist and Environmental Scientist

Years with firm 5 Years Nationality South African

Membership to Professional Societies The South African Council for Natural Scientific Professions (SACNASP): Pr. Sci.

Nat.: 115233

International Association for Impact Assessment South Africa

(IAIAsa Member Number 5045)South Africa (IAIAsa) Member Number 5045

KEY QUALIFICATIONS

Mr Jamie Pote has 15 years extensive professional experience in a wide range of Botanical and Ecological Specialist Assessments in South Africa (Eastern, Western & Northern Cape, Gauteng and Limpopo), Namibia, Mozambique, Democratic Republic of Congo, Republic of Congo and Ghana in the Infrastructure, Mining and Development Sectors. He also has experience in conducting Basic Assessment, Section 24 G, and Mining Permit (Borrow Pit) EMP applications, as well as developing GIS and other tools for Environmental related work.

He has broad ecological experience in a wide range of habitats and ecosystems in Southern, West and Central Africa and has been involved in all stages of project development from inception, through planning and environmental application and authorization (BAR and EMP) to implementation and compliance monitoring (ECO auditing) as an ecologist and as an Environmental Assessment Practitioner. Jamie has a well-deserved reputation for providing quality professional services. His strategy incorporates using proven methodologies with a highly responsive approach to sound environmental management, including developing adaptive methodologies and approaches with available technologies. He is highly capable of working within a team of qualified professionals or in an individual capacity.

EDUCATION

BSc Rhodes University (Botany and Environmental Science) 2001
BSc (Hons) Rhodes University (Botany) 2002

EMPLOYMENT RECORD

2003 – 2014 Self Employed Consultant Specialist Environmental Consultant (Ecology)

2014 (Aug) – present Engineering Advice & Services Environmental Unit Manager

LANGUAGES

SpeakReadWriteEnglishExcellentExcellentExcellentAfrikaansGoodExcellentExcellent

PROJECT EXPERIENCE

BASIC ASSESSMENT APPLICATION PROJECTS (DEDEAT)

•	Basic Assessment Application for Citrus expansion on farm 960, Patensie (Aln du Preez Boerdery)	2014
•	Basic Assessment Application for Citrus expansion on Hitgeheim Farm, Sunland, Eastern Cape	2015
•	Basic Assessment Application for Hankey Housing, Kouga District Municipality	2015

2017

Basic Assessment Application for Erf 14 Kabega, NMBM

•	Basic Assessment Application for Hankey Housing, Kouga District Municipality	2017
-	Basic Assessment Application for Fairwest Rental Housing, Nelson Mandela Bay	2017
-	Basic Assessment Application for South-End Precinct Mixed Use Development, Nelson Mandela Ba	y 2018
•	Basic Assessment Application for Nelson Mandela University Access Road, NMB	2019
•	Basic Assessment Application for Erf 599 Walmer Mixed Use Development, Nelson Mandela Bay	2019
•	Basic Assessment Application for Cookhouse Bridge rehabilitation	2019
•	Basic Assessment Application for Parsonsvlei Erf 984 & 1134 Parsonsvlei	2019
MINING	PERMIT/ENVIRONMENTAL MANAGEMENT PROGRAMME APPLICATIONS (DMR)	
•	Mining BAR/EMP's for Chris Hani DM Borrow Pits - MR00716 (DRPW)	2014
•	Mining BAR/EMP's for Chris Hani DM Borrow Pits - DR02581 (DRPW)	2014
•	Mining BAR/EMP's for Chris Hani DM Borrow Pits - DR08041, DR08247, DR08248 & DR08504 (DR	PW)
		2014
•	Mining BAR/EMP's for Chris Hani DM Borrow Pits - DR08599, DR08601 & DR08570 (DRPW)	2014
•	Mining BAR/EMP's for Chris Hani DM Borrow Pits - DR08235, DR08551 & DR08038 (DRPW)	2014
•	Mining BAR/EMP's for Alfred Nzo DM Borrow Pits - DR08092, DR08093 & DR08649 (DRPW)	2014
•	Mining BAR/EMP's for Alfred Nzo DM Borrow Pits - DR08090, DR08412, DR08425, DR08129, DR08	3109,
	DR08106, DR08104 & DR08099 – Matatiele (DRPW)	
•	Mining BAR/EMP's for Chris Hani DM Borrow Pits - MR00716 (Tarkastad) (DRPW)	2015
•	Mining BAR/EMP's for Chris Hani DM Borrow Pits – Intsika Yethu and Emalahleni (DRPW)	2015
•	Mining BAR/EMP's for Joe Gqabi DM Borrow Pits – Senqu (DRPW)	2015
•	Mining BAR/EMP's for Makana/Ndlambe LM Borrow Pits – Sarah Baartman (DRPW)	2015
•	Mining BAR/EMP's for Amahlathi LM Borrow Pits – Amatole (DRPW)	2015
•	Mining BAR/EMP's for Mbashe/Mqume LM Borrow Pits – Amatole (DRPW)	2015
•	Mining BAR/EMP's for Sundays River Valley LM Borrow Pits – Sarah Baartman (DRPW)	2015
•	Mining BAR/EMP's for Kouga LM Borrow Pits – Sarah Baartman (DRPW)	2015
•	Mining BAR/EMP's for Nkonkobe LM Borrow Pits – (SANRAL)	2016
•	Mining BAR/EMP's for Mbhashe LM Borrow Pits – (SANRAL)	2016
•	Mining BAR/EMP's for Mbizana LM Borrow Pits – (SANRAL)	2016
•	Mining BAR/EMP's for Senqu LM Borrow Pits – (SANRAL)	2016
•	Mining BAR/EMP's for Elundini LM Borrow Pits – (SANRAL)	2016
•	Mining BAR/EMP's for Emalahleni LM Borrow Pits – (SANRAL)	2016
•	Mining BAR/EMP's for Emalahleni LM Borrow Pits – (DRPW)	2016
•	Mining BAR/EMP's for Ikwezi/Baviaans LM Borrow Pits – (DRPW)	2016
•	Mining BAR/EMP's for Ingquza Hill LM Borrow Pits – (SANRAL)	2017
•	Mining BAR/EMP's for Baviaans LM Borrow Pits – (DRPW)	2017
•	Mining BAR/EMP's for Senqu LM Borrow Pits – (DRPW)	2017
•	Mining BAR/EMP's for Kouga/Koukamma LM Borrow Pits – (DRPW)	2017
•	Mining BAR/EMP's for Inkwanca (Enoch Mgijima) LM Borrow Pits – (DRPW)	2017
•	Mining BAR/EMP's for Kouga/Koukamma LM Borrow Pits – (DRPW)	2017
-	Mining BAR/EMP's for Sakhisizwe/Engcobo LM Borrow Pits – (DRPW)	2017
-	Mining BAR/EMP's for Raymond Mahlaba LM Borrow Pits – (DRPW)	2017
-	Mining BAR/EMP's for Camdeboo LM Borrow Pits – (DRPW)	2017
-	Mining BAR/EMP's for Elundini LM Borrow Pits – (DRPW)	2017
-	Mining BAR/EMP's for Emalahleni/Intsika Yethu LM Borrow Pits – (DRPW)	2017
-	Mining BAR/EMP's for 24 Borrow Pits in 6 districts within the Eastern Cape— (SANRAL)	2018
-	Mining BAR/EMP's for Blue Crane Route LM Borrow Pits – (DoT)	2019

SECTION 24G APPLICATIONS

•	12 000 ML Dam constructed on farm 960, Patensie (MGM Trust)	2015
•	Illegal clearing of 20 Ha of lands on Hitgeheim Farm, Sunland, Eastern Cape	2015
ENVIF	ONMENTAL MANAGEMENT, ENVIRONMENTAL CONTROL OFFICER, AUDITING AND MON PROJECTS	IITORING
	Flora Relocation Plan and Permit application for Wildemans Plaas, in NMB	2006
•	EMP submission and ECO for Seaview Garden Estate in NMB	2010
	EMP and ECO for Sinati Golf Estate EMP in BCM, Eastern Cape	2009
•	ECO audits for NMB Road surfacing in NMB (multiple contacts)	2011
•	ECO for Mainstream Windfarm wind monitoring mast installation in Eastern Cape	2010
-	Final EMP submission for Seaview Garden Estate in NMB	2012
•	EMP and ECO for Utopia Estate in NMB	2013
•	ECO for Riversbend Citrus Farm in NMB	2014
•	ECO for Alfred Nzo DM Road resurfacing - DR08071, DR08649, DR08092, DR08418, DR08452, D	R08015,
	DR08085, DR08639 & DR08073 in Eastern Cape - MSBA	2014
•	ECO Audits for Koukamma Flood Damage Road Repairs – Hatch Goba	2014
•	ECO for DRPW IRM Road Maintenance projects in Amahlathi Municipality	2015
•	ECO for DRPW IRM Road Maintenance projects in Makana/Ndlambe Municipality	2015
•	ECO for DRPW IRM Road Maintenance projects in Mbashe/Mqume Municipality	2015
•	ECO for DRPW IRM Road Maintenance projects in Port St Johns, Mbizana, Ingquza Hill LMs	2015
•	ECO and Botanical Specialist for the special maintenance of national route R61 Section 2 from Elin	
	(km 42.2) to N10 (km 85.0) (SANRAL)	2016
•	Environmental Control Officer (ECO): Construction of NSRI Slipway - Port Elizabeth Harbour	2016
•	ECO for SANRAL RRP Road Maintenance projects in Mbashe LM	2016
•	ECO for SANRAL RRP Road Maintenance projects in Nkonkobe LM	2016
•	ECO for SANRAL RRP Road Maintenance projects in Mbizana LM	2016
•	ECO for SANRAL RRP Road Maintenance projects in Senqu LM	2016
•	ECO for SANRAL RRP Road Maintenance projects in Elundini LM	2016
•	ECO and Environmental Management for closure of Bushmans River Landfill site	2016
•	ECO for Citrus expansion on Farm 960, Patensie (AIN du Preez Boerdery)	2017
-	ECO for Citrus expansion on Hitgeheim Farm (Farm 960), Sunland, Eastern Cape	2017
•	DEO for improvement of national route R67 section 5 from Whittlesea (km 0.00) to Swart Kei river (
_	15.40) – Murray & Roberts	2017
• -	ECO for SANRAL RRP Road Maintenance projects in Mbizana LM	2017
•	ECO for DRPW IRM Road Maintenance projects in Raymond Mahlaba LM ECO for DRPW IRM Road Maintenance projects in Inkwanca (Enoch Mgijima) LM	2018 2018
•	1 ,	2010
-	ECO for DRPW IRM Road Maintenance projects in Baviaans LM ECO for DRPW IRM Road Maintenance projects in Sengu LM	2019
•	ECO for DRPW IRM Road Maintenance projects in Seriqu Livi ECO for DRPW IRM Road Maintenance projects in Kouga/Koukamma LM	2019
-	ECO for DRPW IRM Road Maintenance projects in Rouga/Roukanina Livi	2019
-	ECO for DRPW IRM Road Maintenance projects in Sakhisizwe/Engcobo EM	2019
-	ECO for DRPW IRM Road Maintenance projects in Emalahleni/Intsika Yethu LM	2019
•	ECO for Construction of Fairwest Village Housing Project	2019
-	ECO for Construction of Utopia Estate	2019
•	ECO for Construction of NMU West End Student Residences Phases 1 & 3	2019

FLORA AND FAUNA RELOCATION PLANS, PERMITS AND IMPLEMENTATION

•	Flora Relocation for Disco Poultry Farm in NMB	2010
-	Flora Relocation for Mainstream Windfarm in Eastern Cape	2010
	Flora Search and Rescue Plan for Red Cap Wind Farm in Eastern Cape	2012
•	Flora and Fauna Search and Rescue for Mainstream Windfarm in Eastern Cape	2013
-	Flora Search and Rescue for Steytlerville Bulk Water Supply in Eastern Cape (Phase 1, 2 & 3)	2013
	Flora and Fauna Search and Rescue for OTGC Tank Farm, Coega IDZ in NMB	2013
-	Flora and Fauna Search and Rescue for Jeffreys Bay School in Eastern Cape	2013
•	Flora and Fauna Search and Rescue for Riversbend Citrus Farm in NMB	2014
	Flora Search and Rescue for Steytlerville Bulk Water Supply & WTW in Eastern Cape (Phase 4)	2015
•	Flora Search and Rescue for Steytlerville Bulk Water Supply in Eastern Cape (Phase 5)	2016
-	Flora Search and Rescue for Citrus expansion on Farm 960, Patensie (AIN du Preez Boerdery)	2016
-	Flora Search and Rescue for Citrus expansion on Hitgeheim Farm (Farm 960), Sunland, Eastern Capi	e 2017
-	Flora Search and Rescue for Citrus expansion on Boschkraal Citrus Farm, Sunland, Eastern Cape	2018
-	Flora Search and Rescue for Wanhoop pipeline, Willowmore, Eastern Cape	2018
-	Flora Search and Rescue for Wilgekloof pipeline, Willowmore, Eastern Cape	2019
EN	IVIRONMENTAL SCREENING PROJECTS Terrestrial Vegetation Risk Assessment for proposed Skietnek Citrus Farm development (Kirkwood)	2015
-	Preliminary Environmental Risk Assessment: NSRI Slipway Port Elizabeth	2015
-	Environmental Screening Report for Proposed Development of a Dwelling on Erf 899, Theescombe	2015
	Environmental Screening Report for Proposed Development on Erf 559, Walmer, Port Elizabeth	2015
	Environmental Screening Report for Proposed Housing Scheme Development of Erf 8709, Wells Estate	2015
-	Environmental Screening Report for Development of Portion 10 of Little Chelsea No 87, NMB	2015
-	Environmental Screening Report for Proposed Fairwest Social Housing project, Fairview, NMB	2016
-	Environmental Screening Report for Development of Little Chelsea No 25, NMB	2016
-	Environmental Screening Report for Proposed Housing Development of Erf 8700, Kabega Park, NMB	2017
•	Environmental Screening Report for Proposed Housing Development of Erf 14, Kabega Park, NMB	2017
•	Environmental Screening Report for proposed Khayalethu School, Buffalo City	2018
-	Environmental Screening Report for Proposed Life Hospital parking expansion, NMB	2019
•	Environmental Screening Report for Erf 984 & 1134 development, Parsonsvlei, NMB	2019
RC	OAD AND RAILWAY INFRASTRUCTURE PROJECTS	
-	Ecological Assessment for Road Layout for Whiskey Creek- Kenton in Eastern Cape	2006
-	Botanical Assessment for Mn Conveyor Screening Report in NMB	2008
•	Botanical Basic Assessment for Bholani Village Rd, Port St Johns in Eastern Cape	2009
•	Botanical Report, EMP and Rehab Plan for Coega-Colchester N2 Upgrade in NMB	2009
•	Botanical Assessment for Chelsea RD - Walker Drive Ext. in NMB	2010
•	Botanical Assessment for Motherwell - Blue Water Bay Road in NMB	2010
-	Ecological Assessment for Port St John Road in Eastern Cape	2010
-	Ecological Assessment Review for Penhoek Road widening in Eastern Cape	2012
-	Ecological Assessment for R61 road widening in Eastern Cape	2012
	Ecological Assessment for CDC IDZ Mn Terminal, conveyor and railway line	2013

MINING PROJECTS

:	Biophysical Assessment for Humansdorp Quarry in Eastern Cape Botanical Assessment, Rehab Plan & Maps for Quarry-Cathcart & Somerset East in Eastern Cape Botanical Assessment, Rehab Plan & Maps for Quarry - Despatch Quarry in NMB GIS Mapping & Botanical Assessment and Rehab Plan for Quarry - JBay Crushers in Eastern Cape	2006 2006 2006 2006
:	Botanical Assessment, EMP and Rehabilitation Plan for Polokwane Silicon Smelter in Limpopo Application for Mining Permit for Bruce Howarth Quarry in Eastern Cape	2006 2006
	Botanical Assessment for Scoping Report and Detailed Botanical Assessment and Rehab Plan for Elith Coal Mine in Eastern Cape	eni 2007
•	Botanical Assessment, Rehab Plan & Maps for Borrow Pit - Oyster Bay in Eastern Cape	2007
•	Botanical Assessment, Rehab Plan & Maps for Borrow Pit - Bathurst/GHT in Eastern Cape	2007
•	Botanical Assessment, Rehab Plan & Maps for Borrow Pit – Jeffreys Bay in Eastern Cape	2007
•	Botanical Assessment, Rehab Plan & Maps for Borrow Pit - Storms river/Kareedouw in Eastern Cape	2007
•	Botanical Assessment for Zwartenbosch Quarry in Eastern Cape	2008
•	Botanical description & map production for Quarry - Rudman Quarry in Eastern Cape	2008
•	Botanical Basic Assessment, Rehab Plan & Maps for Borrow Pit - Rocklands/Patensie in Eastern Cape	2008
•	Botanical Assessment & Maps for Sandman Sand Gravel Mine in Eastern Cape	2008
•	Botanical Assessment & GIS maps for Shamwari Borrow Pit in Eastern Cape	2008
•	Detailed Botanical Assessment, EMP and Rehab Plan for Kalakundi Copper/Cobalt Mine in Democratic	
	Republic of Congo	2008
•	Botanical Assessment, Rehab Plan & Maps for Borrow Pit Humansdorp/Oyster Bay in Eastern Cape	2008
•	Botanical Assessment, Rehab Plan & Maps for AWRM - Cala in Eastern Cape	2008
•	Botanical Assessment, Rehab Plan & Maps for AWRM - Camdeboo in Eastern Cape	2008
•	Botanical Assessment, Rehab Plan & Maps for AWRM - Somerset East in Eastern Cape	2008
•	Botanical Assessment, Rehab Plan & Maps for AWRM - Nkonkobe in Eastern Cape	2008
•	Botanical Assessment, Rehab Plan & Maps for AWRM - Ndlambe in Eastern Cape	2008
•	Botanical Assessment, Rehab Plan & Maps for AWRM - Blue Crane Route in Eastern Cape	2008
•	Botanical Assessment, EMP and Rehabilitation Plan for AWRM - Cathcart in Eastern Cape	2008
•	Botanical Assessment, GIS maps and Rehab Plan for Mthatha Prospecting in Eastern Cape	2008
•	Regional Botanical Map for mining prospecting permit for Welkom Regional mapping in	2008
•	Ecological Assessment and Mining and Rehabilitation Plan for Baghana Mining in Ghana	2010
•	Ecological Assessment for Bochum Borrow Pits in Limpopo	2013
•	Ecological Assessment and Mining and Rehabilitation Plan for Greater Soutpansberg Mining Project in	
	Limpopo (3 proposed Mines)	2013
•	Ecological Assessment for Thulwe Road Borrow Pits in Limpopo	2013
ENVIRO	DNMENTAL MANAGEMENT PLANS	
•	Floral Survey for Mbotyi Conservation Assessment in Eastern Cape	2005
•	Identifying and Assessment on Aquatic Weeds for Pumba Private Game Reserve in Eastern Cape	2005
•	Biodiversity & Ecological Processes for Bathurst-Commonage in Eastern Cape	2006
•	EMP for Kromensee EMP (Jeffries Bay) in Eastern Cape	2006
•	Baseline Botanical Study, Vegetation mapping and EMP for Local Nature Reserve for Plettenberg Bay	
	Lookout LNA in Western Cape	2009
•	Basic Botanical Assessment for Kromensee EMP (Jeffries Bay) in Eastern Cape	2010
•	Wetland Management Plan for NMB Portnet in NMB	2010

•	Botanical Assessment for PE Airport Extention in NMB	2006
•	Botanical Assessment for Kidd's Beach Desalination Plant in BCM, Eastern Cape	2006
•	Botanical Assessment and GIS mapping for golf course realignment for East London Golf Course	in BCM,
	Eastern Cape	2007
•	Botanical Assessment for Radar Mast construction for South African Weather Service - BCM and	NMB 2008
•	Botanical Assessment for Jansenville Cemetery in Eastern Cape	2009
•	Botanical Assessment for Kouga Dam wall upgrade in Eastern Cape	2012
•	Botanical Assessment for Zachtevlei Dam (Lady Grey)	2017
•	Botanical Assessment for Gcebula River bridge (Peddie)	2017
•	Ecological Assessment for Amalinda crossing, Buffalo City	2019
POV	VERLINE INFRASTRUCTURE PROJECTS	
•	Botanical Assessment for Steynsburg - Teebus 132 kV powerline in Eastern Cape	2004
•	Botanical Assessment for Eskom132kV Dedisa Grassridge Power line-Coega in NMB	2006
•	Botanical Assessment for Eskom Power line – Tyalara-Wilo in Eastern Cape	2006
•	Species of Special Concern Mapping Transmission Line for San Souci to Nivens Drift 132kV powers	
	NMB	2009
•	Botanical Assessment for Eskom Powerline - Albany-Kowie in Eastern Cape	2009
•	Botanical Assessment for Dedisa-Grassridge Powerline in Eastern Cape	2010
•	Ecological Assessment for Grahamstown-Kowie Powerline in Eastern Cape	2010
•	Ecological Assessment for Dieprivier Karreedouw 132kV Powerline in Eastern Cape	2012
•	Flora and Fauna search and Rescue plan for Van Stadens Windfarm Powerline in NMB	2012
•	Rehabilitation Plan and Auditing for Grassridge-Poseidon Powerline Rehab in Eastern Cape	2013
•	Eskom Solar one Ecological Walkdown: Nieuwehoop 400 kV powerline	2015
•	Ecological Assessment: Dieprivier-Karreedouw 132kV Powerline realignment in Kouga LM	2016
•	Eskom Ecological Walkdown: Dieprivier-Karreedouw 132 kV Powerline in Kouga LM	2016
PIPE	ELINE INFRASTRUCTURE PROJECTS	
•	Detailed Botanical Assessment for Port Alfred water pipeline in Eastern Cape	2004
•	Botanical & Floristic Report for Hankey pipeline in Eastern Cape	2006
•	Environmental Risk Assessment for Elands River pipeline in Eastern Cape	2007
•	Detailed Botanical Assessment for Motherwell Pipeline in NMB	2007
•	Detailed Botanical Assessment, GIS maps for Erasmuskloof Pipeline in Eastern Cape	2007
•	Map Production for Russell Rd Stormwater in NMB	2008
•	Basic Botanical Assessment for Albany Pipeline in Eastern Cape	2008
•	Species of Special Concern Mapping for Seaview Pipeline in NMB	2009
•	Species of Special Concern Mapping for Chelsea Bulk Water Pipeline in NMB	2009
•	Basic Botanical Assessment for Wanhoop farm pipeline in Eastern Cape	2010
•	Basic Botanical Assessment for Chatty Sewer in NMB	2010
•	Detailed Ecological Assessment for Suikerbos Pipeline in Gauteng	2012
-	Ecological Assessment for Steytlerville Bulk Water Supply in Eastern Cape (Phase 4)	2013
-	Ecological Assessment for Steytlerville Bulk Water Supply in Eastern Cape (Phase 5)	2013
-	Ecological Assessment for Wanhoop-Willowmore Bulk Water Supply in Eastern Cape	2016
:	Ecological Assessment for Butterworth Emergency Bulk Water Supply (Lady Cray)	2017
-	Ecological Assessment for Karringmelkspruit Emergency Bulk Water Supply (Lady Grey) Botanical Assessment for Nagamakhwe Regional Water Supply Scheme (Phase 3)	2017 2018
-	DOJADICALASSESSITERI TOLINOOMITAKIIWE IZEOJOHALWAJELSUODIV SCHEME (IZHASE 5)	////

WIND FARM AND PHOTOVOLTAIC INFRASTRUCTURE PROJECTS

-	Botanical Assessment for Electrawinds Windfarm Coega in NMB	2010
•	Botanical Assessment and Open Space Management Plan for Mainstream Windfarm Phase 2 in Easte	rn
	Cape	2010
-	Ecological Assessment for Inca Energy Windfarm in Northern Cape	2011
•	Ecological Assessment for Universal Windfarm in NMB	2011
•	Ecological Assessment for Broadlands Photovoltaic Farm in the Eastern Cape	2011
•	Ecological Assessment for Windcurrent Wind Farm in Eastern Cape	2012
SPE	CIALISED ECOLOGICAL REPORTS	
•	Botanical & Riparian Assessment for Orange River Weirs-Boegoeberg, Douglas Dam and Sendelingsd Northern Cape	drif in 2006
	Botanical Assessment for State of the Environment Report for Chris Hani District Municipality SoER in	2000
-	Eastern Cape	2003
-	Forestry Rehabilitation Assessment Report for Amahlathi Forest Rehabilitation in Eastern Cape	2007
•	Botanical Sensitivity Analysis for LSDP, Greenbushes-Hunters Retreat in NMB	2008
•	Representative for landowner group for Seaview burial Park in NMB	2010
	Mapping of pipeline for Kenton Water Board in Eastern Cape	2010
	Rehabilitation Plan for N2 Upgrade - Coega to Colchester in NMB	2010
	Rehabilitation Plan for Nieu Bethesda in Eastern Cape	2011
	Mapping and Ecological services for Congo Agriculture in Republic of Congo	2013
	Section 24G Assessment and Rehabilitation Plan for Bingo Farm in Eastern Cape	2014
	Green Star Rating Ecological Assessment for SANRAL office, Bay West City, NMBM	2015
•	Rehabilitation Plan for Hitgeheim Farm (Farm 960), Sunland, Eastern Cape	2017
AGR	ICULTURAL PROJECTS	
	Botanical Assessment and Flora Relocation Plan for Wildemans Plaas, in NMB	2006
•	Botanical Assessment and Open Space Management Plan for Kudukloof in NMB	2010
•	Botanical Assessment and Open Space Management Plan for Landros Veeplaats in NMB	2010
•	Ecological Assessment for Tzaneen Chicken Farm in Limpopo	2013
•	Ecological Assessment for Doornkraal Pivot (Hankey) in Eastern Cape	2014
•	Ecological Assessment for Citrus expansion on Farm 960, Patensie	2014
•	Ecological Assessment for Citrus expansion on Hitgeheim Farm, Sunland, Eastern Cape	2015
BUSI	INESS AND INDUSTRIAL DEVELOPMENT PROJECTS	
	Botanical Assessment for Kenton Petrol Station in Eastern Cape	2005
•	Botanical Assessment and RoD amendments for Colchester - Petrol Station in NMB	2005
•	Ecological Assessment for Bay West City	2007
•	Botanical Assessment for Bluewater Bay Erf 805 in NMB	2009
•	Botanical Assessment and Open Space Management Plan for Petro SA Refinery, Coega IDZ in NMB	2010
•	Ecological Assessment for OTGC Tank Farm in NMB	2012
•	Ecological Assessment for Green Star grading for SANRAL in NMB	2014
•	Ecological Assessment for Bay West City ENGEN Service Station	2015

HOUSING DEVELOPMENT PROJECTS

-	Botanical Assessment for Bridgemead – Malabar PE in NMB	2004
•	Botanical Basic Assessment for Trailees Wetland Assessment in Eastern Cape	2005
•	Botanical Assessment and Rehab Plan for Arlington Racecourse - PE in NMB	2005
•	Botanical Assessment for Smart Stone in NMB	2005
-	Botanical Assessment for Peninsular Farm (Port Alfred) in Eastern Cape	2005
-	Botanical Assessment for Mount Pleasant - Bathurst in Eastern Cape	2005
•	Botanical Assessment and RoD amendments for Colchester Erven 1617 & 1618 (Riverside) in NMB	2005
-	Basic Botanical Assessment for Parsonsvlei 3/4 in Eastern Cape	2005
-	Botanical Assessment for Gonubie Portion 809/9 in BCM, Eastern Cape	2006
-	Botanical Assessment for Glengariff Farm 723 in BCM, Eastern Cape	2006
-	Botanical Assessment for Gonubie Portion 809/10 in BCM, Eastern Cape	2006
-	Botanical Assessment for Gonubie Portion 809/4 & 5 in BCM, Eastern Cape	2006
-	Botanical Assessment for Plettenberg bay - Ladywood 438/1&3 in Western Cape	2006
-	Botanical Assessment and Rehab Plan for Winterstrand Desalination Plant in BCM	2006
-	Botanical Assessment for Bosch Hoogte in NMB	2006
•	Botanical Assessment for Plettenberg bay Farm 444/38 in Western Cape	2006
•	Botanical Assessment for Plettenberg Bay - 444/27 in Western Cape	2006
-	Botanical Assessment for Leisure Homes in BCM, Eastern Cape	2006
-	Botanical Assessment for Plettenberg Bay - 438/24 in Western Cape	2007
•	Botanical Assessment for Plettenberg Bay - Olive Hills 438/7 in Western Cape	2007
-	Vegetation Assessment for Kwanokuthula RDP housing project in Western Cape	2008
•	Site screening assessment for Greenbushes Site screening in NMB	2008
•	Botanical Assessment for Fairfax development in Eastern Cape	2008
•	Botanical Assessment for Plettenberg Bay Brakkloof 50&51 in Western Cape	2008
•	Botanical Assessment, GIS mapping for Theescombe Erf 325 in NMB	2008
•	Site Screening for Mount Road in NMB	2008
•	Botanical Assessment for Greenbushes Farm 40 Swinburne 404 in NMB	2008
•	Botanical Assessment for Greenbushes 130 in NMB	2008
•	Botanical Assessment for Greenbushes Kuyga no. 10 in NMB	2008
•	Botanical Assessment for Kouga RDP Housing in Eastern Cape	2009
•	Botanical Assessment for Fairview Erf 1226 (Wonderwonings) in NMB	2009
•	Species List Compilation for Zeeloeirivier Humansdorp in Eastern Cape	2009
•	Botanical Assessment for Woodlands Golf Estate (Farm 858) in BCM, Eastern Cape	2009
•	Botanical Assessment for Plettenberg Bay - 438/4 in Western Cape	2009
•	Botanical Assessment for The Crags 288/03 in Western Cape	2010
•	Revision of Ecological Assessment for Fairview Housing - revision in NMB	2010
•	Botanical Assessment, EMP and Open Space Management Plan for Hornlee Housing Development in	1
	Western Cape	2010
•	Botanical Assessment for Little Ladywood in Western Cape	2010
•	Botanical Assessment and Open Space Management Plan for Motherwell NU31 in NMB	2010
•	Botanical Assessment and Open Space Management Plan for Plett 443/07 in Western Cape	2010
•	Botanical Assessment for Willow Tree Farm in NMB	2010
•	Flora Search and Rescue Plan for Kwanobuhle Housing in Western Cape	2011
•	Ecological Assessment for Ethembeni Housing in NMB	2012
•	Ecological Assessment for Pelana Housing in Limpopo	2012
•	Ecological Assessment for Lebowakgoma Housing in Limpopo	2013
•	Ecological Assessment for Giyani Development in Limpopo	2013
•	Ecological Assessment for Palmietfontein Development in Limpopo	2013

	Ecological Assessment for Seshego Development in Limpopo Botanical Assessment for Sheerness Road in BCM, Eastern Cape Ecological Assessment for Hankey Housing, Kouga District Municipality Ecological Assessment for erf 14, Kabega, Port Elizabeth Ecological Assessment for Fairwest Rental Housing, Port Elizabeth Ecological Assessment for South-End Precinct Mixed Use Development, Nelson Mandela Bay	2013 2013 2015 2017 2017 2018
GOLF E	STATE AND RESORT DEVELOPMENT PROJECTS	
:	Botanical Assessment, EMP and Rehabilitation Plan for Tiffendel Ski Resort in Eastern Cape Botanical Assessment for Rockcliff Resort Development in BCM, Eastern Cape Botanical Assessment for Rockcliff Golf Course in BCM, Eastern Cape Species List& Comments Report for Kidds Beach Golf Course in BCM, Eastern Cape Botanical Assessment for Plettenberg Bay -Farm 288/03 in Western Cape	2006 2007 2008 2009 2009
MIXED	USE DEVELOPMENT PROJECTS	
	Botanical Assessment and GIS mapping for Madiba Bay Leisure Park in NMB Botanical Assessment and GIS mapping for Madiba Bay Leisure Park in NMB Botanical Basic Assessment for Cuyler Manor (Farm 320), Uitenhage in NMB Botanical Assessment and GIS maps for Utopia Estate PE in NMB Botanical Assessment, GIS maps, Open Space and Rehab Plans for Fairview Erf 1082 in NMB Botanical Assessment, EMP and Open Space Management Plan for Bay West City in NMB	2007 2007 2007 2008 2009 2010
ECO-ES	STATE DEVELOPMENT PROJECTS	
	Botanical Assessment for Rosehill Farm in Eastern Cape Botanical Assessment for Resolution Game Farm in Eastern Cape Botanical Assessment for Gonubie Portion 809/11 in BCM, Eastern Cape Botanical Assessment for Kidd's Beach portion 1075 in BCM, Eastern Cape Botanical Assessment, EMP and Rehabilitation Plan for Seaview Eco-estate in NMB Botanical Assessment for Kidd's Beach portion 1076 in BCM, Eastern Cape Botanical Assessment for Palm Springs, Kidds Beach East London in BCM, Eastern Cape Botanical Assessment for Nahoon Farm 29082 in BCM, Eastern Cape Botanical Assessment for Roydon Game farm, Queenstown in Eastern Cape Botanical Assessment for Winterstrand Estate (Farm 1008) in BCM, Eastern Cape Botanical Assessment for Homeleigh Farm 820 in BCM, Eastern Cape Botanical Basic Assessment, Rehab Plan & Maps for Candlewood, Tsitsikamma in Western Cape Botanical Assessment - Poultry Farm for Coega Kammaskloof Farm 191 in NMB Botanical Assessment - Housing development for Coega Ridge in NMB Botanical Assessment, Rehabilitation Plan, EMP and GIS maps for Amanzi Estate in NMB, Detailed Botanical Assessment and Open Space Management Plan for Olive Hills in Western Cape Botanical Assessment and EMP for Zwartenbosch Road in Eastern Cape Botanical Re-Assessment of Swanlake Eco Estate in Aston Bay, Eastern Cape	2005 2005 2005 2006 2006 2006 2007 2007 2007 2007 2008 2008 2010 2010 2018
GIS ANI	D IT DEVELOPMENT	
:	Development of GIS databases and mapping tools for Manifold GIS software Landsat Image classification and analysis (Congo Agriculture)	2008 2010

Development of iAuditor Environmental Audit templates (DRPW audits)

2014

CONFERENCES AND PUBLICATIONS

- Pote, J., Shackleton, C.M., Cocks, M. & Lubke, R. 2006. Fuelwood harvesting and selection in Valley Thicket, South Africa. <u>Journal of Arid Environments</u>, 67: 270-287.
- Pote, J., Cocks, M., Dold, T., Lubke, R.A. and Shackleton, C. 2004. The homegarden cultivation of indigenous medicinal plants in the Eastern Cape. <u>Indigenous Plant Use Forum</u>, 5 - 8 July 2004, Augsburg Agricultural School, Clanwilliam, Western Cape.
- Pote, J. & Lubke, R.A. 2003. The selection of indigenous species suitable for use as fuelwood and building materials as a replacement of invasive species that are currently used by the under-privileged in the Grahamstown commonage. Working for Water Inaugural Research Symposium 19 21 August 2003, Kirstenbosch. Poster presentation.
- Pote, J. & Lubke, R.A. 2003. The screening of indigenous pioneer species for use as a substitute cover crop for rehabilitation after removal of woody alien species by WfW in the grassy fynbos biome in the Eastern Cape. Working for Water Inaugural Research Symposium 19 21 August 2003, Kirstenbosch, South Africa.

RESEARCH EXPERIENCE

- Resource assessment of bark stripped trees in indigenous forests in Weza/Kokstad area (June 2000; Dr. C. Geldenhuis & Mr. M. Kaplin).
- Working for Water research project for indigenous trees for woodlots (December 2000/January 2001; Prof R.A. Lubke, Rhodes University).
- Project coordinator and leader of the REFYN project A BP conservation gold award: Conservation and Restoration of Grassy-Fynbos. A multidisciplinary project focusing on management, restoration and public awareness/education (2001 2002).
- Conservation Project Management Training Workshops: Royal Geographical Society, London 2001 Fieldwork Techniques, Habitat Assessment, Biological Surveys, Project Planning, Public Relations and Communications, Risk Assessment, Conservation Education
- Selection and availability of wood in Crossroads village, Eastern Cape, South Africa. Honours Research Project 2002. Supervisors: Prof. R.A. Lubke & Prof. C. Shackleton.
- Floral Morphology, Pollination and Reproduction in Cyphia (LOBELIACEAE). Honours Research Project 2002.
 Supervisor: Mr. P. Phillipson.
- Forestry resource assessment of bark-stripped species in Amatola District (December 2002; Prof R.A. Lubke).
- Homegarden Cultivation of Medicinal Plants in the Amathole area. Postgraduate Research Project (2003-2005; Prof R.A. Lubke, Prof C.M. Shackleton and Ms C.M., Cocks).



herewith certifies that **Jamie Robert Claude Pote**

Registration Number: 115233

is a registered scientist

in terms of section 20(3) of the Natural Scientific Professions Act, 2003 (Act 27 of 2003)

in the following fields(s) of practice (Schedule 1 of the Act)

Ecological Science (Professional Natural Scientist)

Effective 20 July 2016 **Expires** 31 March 2021



Chairperson

Chief Executive Officer

To verify this certificate scan this code